

Wednesday, 20th May 2015 Company Announcement Office Australian Securities Exchange rimfire pacific mining nl a.c.n. 006 911 744

ASX Code "RIM"

Exchange Tower Suite 411, 530 Little Collins Street Melbourne Victoria Australia. 3000

T 61 3 9620 5866 F 61 3 9620 5822 E rimfire@rimfire.com.au W www.rimfire.com.au

Yoes Area Assays confirm Copper Anomalism with Gold Present First pass RC drill program intersects sizable widths

Rimfire Pacific Mining NL (ASX:RIM) ("Rimfire" or "The Company") is pleased to report the assay results from the completed first pass RC drilling program, of 13 holes (1,114m) examining gold and copper targets at two locations within the Yoes Lookout area, 6km due east of the Sorpresa gold and silver resource, (Figure 2) at Fifield NSW.

The drilling program intersected skarn style geology with assays confirming copper mineralisation (as *chalcopyrite*) with some associated gold. The Company considers the Yoes results as significant in terms of the new geology encountered, the context of the assays received and the copper anomalism observed at Yoes and elsewhere in the Fifield district.

Highlights RC Drilling completed April 2015 at Yoes

* A 13 hole (1114m) RC Drilling reconnaissance program was completed on 2 targets, as follows:

- Tholes examining part of an area of the known surface gold geochemistry anomaly (1.7km strike) with each hole intersecting gold, in widths from 2m to 16m, generally in the range 0.2g/t to 0.3g/t Au
- 6 holes to partially test the magnetic feature to the east, confirming the potential for copper and gold, as indicated in surface geochemistry. Each hole intersected copper anomalous zones and some gold

The best intervals gave strongly anomalous copper associated with magnetite-pyrite-chalcopyrite

- Fi0563 assayed 30m @ 0.11% Cu from 102m, including 4m @ 0.27% Cu
- Fi0560 assayed 56m @ 0.06% Cu from 40m, incl. 4m @ 0.12% Cu, plus 4m @ 0.14g/t Au from 62m

Skarn style hydrothermal alteration system anomalous in Cu occurs at the magnetic target

- Field observation include coarse chalcopyrite mineralisation (see photo page 3) in cross cutting carbonate veins and chalcopyrite as disseminated 'blebs' in the skarn style geology
- 5 of 6 holes intersected the mineralised skarn style material

Gold mineralisation was encountered at both targets

Although low level gold grades were returned, the results successfully demonstrate the mineralisation potential

An additional 420m of RC drilling targeted on gold and copper will occur in May at Yoes to the north

Reconnaissance drilling will be located 700m north of the assay results reported, testing a new target

CEO, John Kaminsky commented:

"The assay results from the April drill program conducted at Yoes confirm the copper-gold potential of this location with exciting skarn style geology hosting copper sulphides (chalcopyrite) and some associated gold.

"Prior to drilling, we knew that the Yoes area had a substantial surface gold expression (approximately 1.7km in length and 200m width to date), with a noted copper signature in places. The new information gained from this short drill program is an important positive development at Fifield. Accordingly, we have decided to expand our exploration licence holdings with a recent application for another 200km².

"Rimfire had originally identified the Yoes area as prospective for porphyry copper-gold systems, and this concept remains on the radar with these latest findings, but we are also considering additional mineralisation models, based on our observations. Yoes and its surrounds will be further examined in May, with an additional 420m of RC drilling planned to occur in the northern part of the known surface expression.


"Further magnetic anomalies analogous to Yoes, and therefore considered prospective for copper-gold mineralisation, have been identified on current tenement holdings and the new licence application area.

"Additionally, a new RC drilling program is currently operating between Sorpresa and Yoes, in the Eclipse Trend location. We are looking at the gold-copper potential within three target areas. Up to 2,000m of RC drilling will be deployed to examine known surface geochemistry (gold, copper and base metal) along the 2.2km strike.

"The area contained between the Eclipse and Yoes areas is an approximate 4km^2 gold anomaly in the surface, with associated copper and base metal, as defined by auger drilling, rockchips and soil geochemistry. The area has negligible RC drilling to date, and represents potential discovery upside for the company as this area continues to be better understood.

Yoes additional RC Drilling Comments

Figure 1



The drill program (6 holes) that focused on the magnetic feature at Yoes and has successfully defined a new skarn style hydrothermal alteration system anomalous in Cu.

The cross section shown in Figure 5 shows the skarn style zones with assays. The chalcopyrite-pyrite-magnetite geology zone is open in two directions on section and along strike to the north & south.

The magnetic model used prior to drilling will require some additional geophysical modelling and the lower intensity magnetic areas will be tested in due course for the possibility of higher grade copper also.

Petrology is being undertaken to help determine the actual character and genetic association of the skarn type body to its originating parent magma/mineralisation style. This could act as an important vector to the type of zonation and mineralisation to be expected in the system, and possible guidance on scale and distance associations

to the skarn type material. The skarn style geology is the current interpretation based on mineralogy and textures observed in hand specimen RC chips & fpXRF geochemistry.

Additional drill programs and reporting at Fifield

Sorpresa

An interim assay report will be released shortly, covering the shallow RC drill program which has been examining the structural controls and the mineralisation distribution trends at Trench 31, within the Sorpresa gold and silver resource.

Closer spaced drilling is revealing new structure and geology, not previously identified within Sorpresa, including vertical structures in the footwall to the mineralisation, some hosting quartz veins with visible gold present. This knowledge adds to the Company's capacity to seek further upside within the current Sorpresa resource.

Deeper discovery drill holes (approx. to 200m depth) will be placed at Sorpresa, to the south, on the pipe like IP/gravity anomaly looking to establish an additional gold-silver sulphide connection to the main Sorpresa resource.

The Company remains active pursuing work programs that maintain the Company strategy to enhance and evaluate the Sorpresa resource whilst continuing active regional discovery.

JOHN KAMINSKY CEO and Managing Director

Figure 2: Fifield Prospect and Concept Map with location of the Sorpresa Resource and RC Drilling underway or planned in May 2015

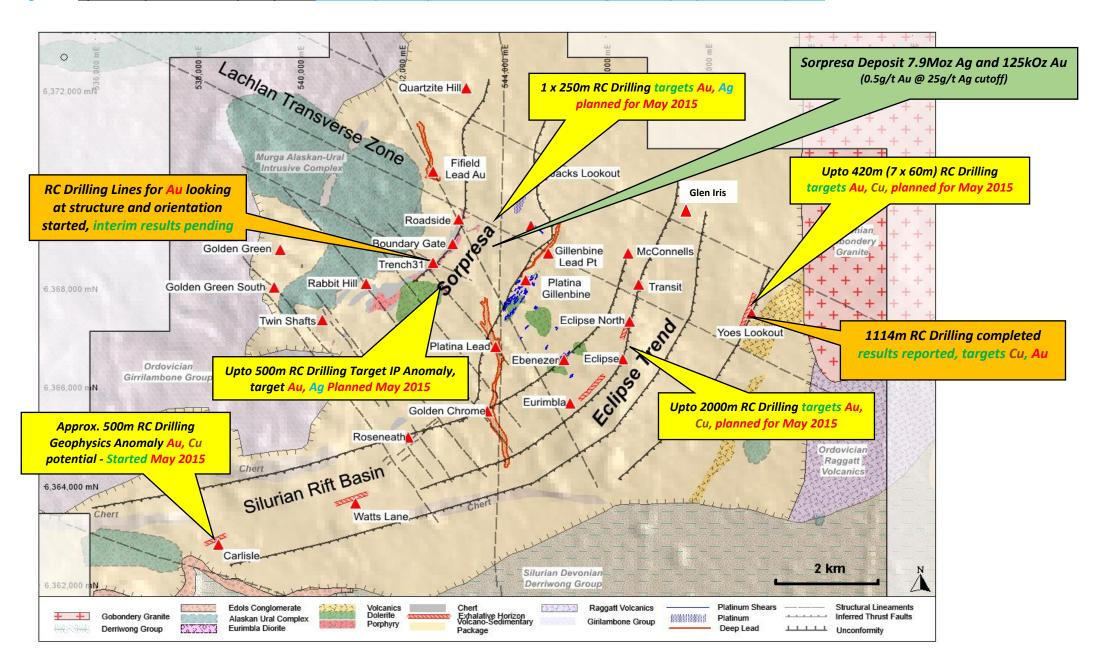


Figure 3: Plan view, RC drill holes at Yoes Magnetic Prospect, best intersections on magnetic target and 1VD RTP aeromagnetic image, with Cu in auger

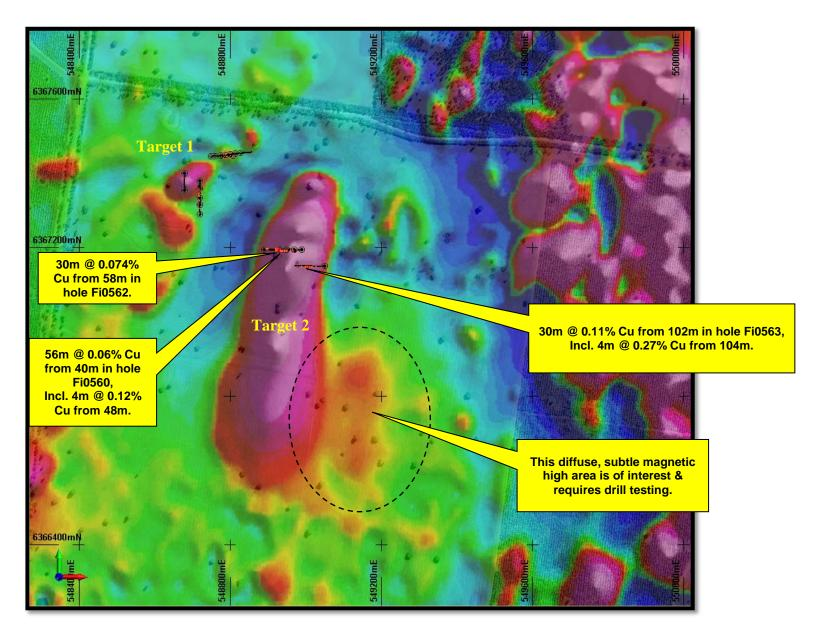


Figure 4: Plan view close up, RC drill holes at Yoes Magnetic Prospect, best intersections and 1VD RTP aeromagnetic image, with Cu in auger

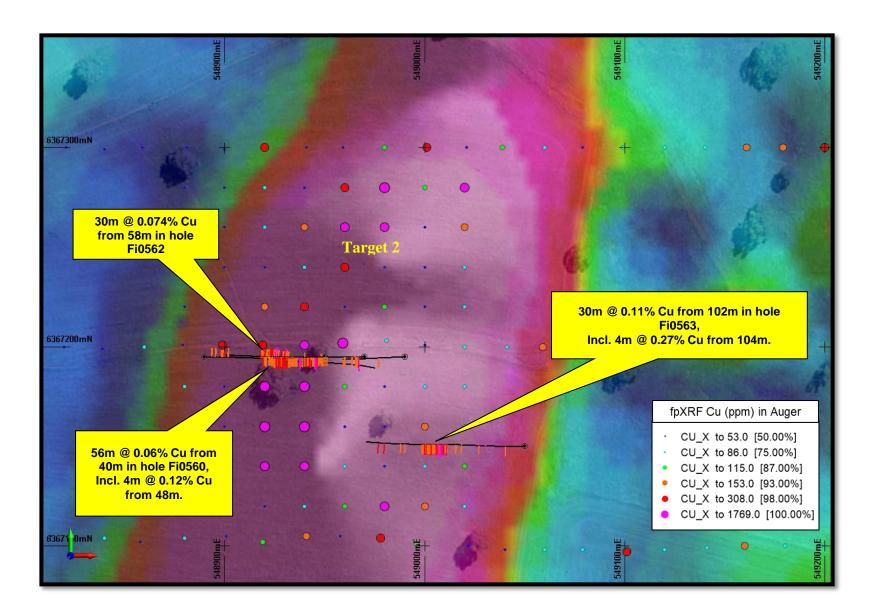


Figure 5: Yoes Mag / Cu Target: Cross Section 6367175mN (60m window) Lithology, fpXRF Cu graphs & Significant Cu & Au Intersections (2m composite)

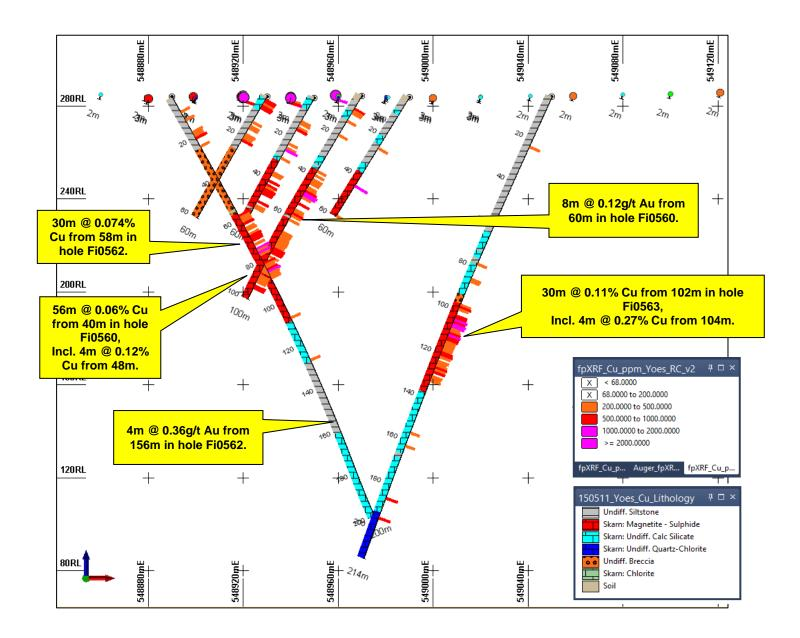


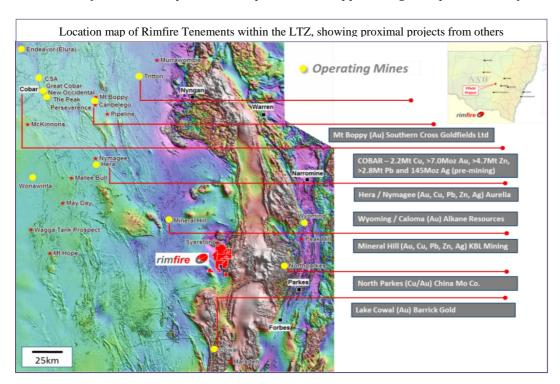
Table 2: Assays RC drilling at Yoes Prospect

Hole ID	Easting (m GDA94)	Northing (m GDA94)	Survey Base	RL (mAHD)	Dip (°)	GDA Azimuth (°)	Depth (m)	Drilling Type	Prospect	From (m)	To (m)	Down hole Length (m)	Au (g/t)	Cu (ppm)
Fi0551	548680	6367400	GPS	293	-60	180	60	RC	Yoes Lookout	24	26	2	0.77	NA
Fi0552	548680	6367355	GPS	291	-60	360	60	RC	Yoes Lookout	12	16	4	0.29	NA
Fi0553	548720	6367380	GPS	294	-60	180	80	RC	Yoes Lookout	44	52*	8	0.32	NA
									** * * *	76	EOH	4	0.21	NA
F:0FF 4	5.40720	6267260	CDC	202	00		40	200	*includes a 4m comp		-	2	0.62	21.0
Fi0554	548720	6367360	GPS	292	-90	0	40	RC	Yoes Lookout	0	2	2	0.62	NA
										12	16	2	0.12	NA
										36	38	2	0.28	NA
Fi0555	548720	6367335	GPS	290	-60	360	60	RC	Yoes Lookout	12	14	2	0.20	NA
										18	22	4	0.15	NA
										28	32	4	0.39	NA
										36	44	8	0.34	NA
Fi0556	548720	6367315	GPS	289	-60	360	60	RC	Yoes Lookout	0	4	4	0.26	NA
										28	30	2	0.22	NA
										40	48	8	0.20	NA
Fi0557	548720	6367290	GPS	288	-60	360	60	RC	Yoes Lookout	0	2	2	0.15	NA
110337	3-10720	0307230	0.5	200		300	- 00		1003 2000000	44	60	16	0.23	NA
Fi0558	548930	6367195	GPS	284	-60	270	60	RC	Yoes Lookout Copper	2	6	4		658
Fi0559	548950	6367195	GPS	284	-61	267.8	60	RC	Yoes Lookout Copper	40	46	6		913
Fi0560	548970	6367195	GPS	284	-60	270	100	RC	Yoes Lookout Copper	40	96	56		597
									incl.	40	44	4		926
									incl.	48	52	4		1,226
										62	66	4	0.14	
Fi0561	548990	6367195	GPS	284	-59	267.2	60	RC	Yoes Lookout Copper	44	46	2		990
110301	3-10330	0307133	0.5	201		207.2	- 00		roes Lookout Copper		-10	_		330
Fi0562	548890	6367195	GPS	284	-61	91.1	200	RC	Yoes Lookout Copper	58	88	30		741
									incl.	72	78	6		1,400
	-		_							156	160	4	0.30	
							_							
Fi0563	549050	6367150	GPS	284	-66	270.1	214	RC	Yoes Lookout Copper	102	132	30		1,052
									incl.	104	108	4		2,680

ABOUT RIMFIRE PACIFIC MINING AND COMPETENT PERSON DECLARATION

Rimfire Pacific Mining is an ASX listed (code: RIM) resources exploration company that has its major emphasis focused at Fifield in central NSW, located within the Lachlan Transverse Zone (LTZ). Rimfire interprets a rift basin setting at Fifield, Back Arc to the World Class Macquarie Arc, and traversed by the crustal scale Lachlan Transverse Zone (LTZ) which is host to multiple styles of significant mineralisation, with combined multimillion ounce gold equivalent potential.

In 2010 the Company delivered a greenfields gold and silver discovery, named "Sorpresa", in the Fifield district. Subsequent exploration has provided evidence that the "Wider Sorpresa Area" is now considered a significant gold mineralised system of some promise with potential for copper. The gold is predominantly native gold.



The current main Sorpresa Strike line containing gold and silver mineralisation is approximately 1.5km in length and is at various stages of further discovery extension drilling. The Company announced a JORC 2012 Compliant Inferred & Indicated Maiden resource for Sorpresa in December 2014, which comprises 6.4Mt for 7.9Moz of silver and 125kOz of gold (at 0.5g/t Au & 25g/t Ag cutoff).

The Company has now established multiple project areas of importance involving hard rock Gold (Au), Silver (Ag), Platinum (Pt) and Base Metals within a 6km radius of the Sorpresa discovery covering an extensive prospective 35km² area at Fifield, which is part of the contiguous 313km² tenement position held. Prioritized current prospects and targets are being systematically assessed with more than **25 targets** revealed to date.

The latest presentations on the Company are at hyperlinks:

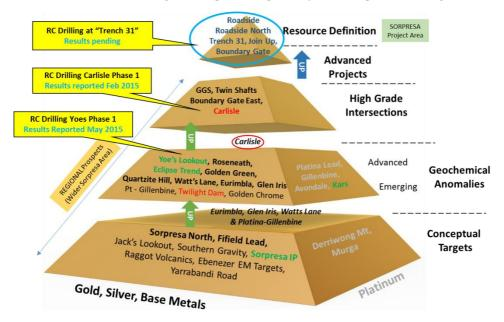
<u>Rimfire Exploration Presentation - AGM 14 November 2014</u> <u>Exploration Industry Presentation and Rimfire Benchmarking - AGM 14 November 2014</u>

A 3D Exploration Model, as at May 2014, depicting gold mineralisation at Sorpresa with a description of the RC drill program goals at that time is available as a *yideo by hyperlink: Click Here.*

Regional Prospects within 6km Radius of Sorpresa Project Area at Fifield

Prioritized current prospects and targets within 6kms of Sorpresa are being systematically assessed. Rimfire interprets a rift basin setting at Fifield, Back Arc to the World Class Macquarie Arc, and traversed by the crustal scale Lachlan Transverse Zone (LTZ) is host to multiple styles of significant mineralisation, with combined multimillion ounce gold equivalent potential. To date more than **25 targets are revealed**.

The prospect pyramid below ranks these prospects which are grouped into 7 manageable "Target Domains", for gold and base metals, in terms of their logistical, spatial, deposit style and exploration stage;



Rimfire Prospect Pyramid illustrated at increasing stages of advancement from Conceptual targets, Emerging and Advanced Geochemical Anomalies, Prospects with High Grade intersections, and Advanced Targets, and a Resource at Sorpresa.

- 1. Sorpresa (Carbonate Base Metal Epithermal Au/Ag) Roadside North, Roadside, Original Sorpresa
- 2. Sorpresa (Carbonate Base Metal Epithermal Au) Join-Up, Boundary Gate, Boundary Gate East, Trench 31
- **3. Eclipse Trend (Au-VMS / Epithermal)** McConnell's, Transit, Eclipse North, Eclipse, Eurimbla, Golden Chrome, Roseneath, Watt's Lane, Carlisle.
- 4. Yoes Lookout (Skarn and Structurally controlled Greenstone and Sediment hosted Au, possible Porpyhry Cu-Au target style)
- **5. Orogenics (Structurally controlled Greenstone and Sediment hosted Au)-** Golden Green, Golden Green South, Twin Shafts, Rabbit Hill, Golden Green East.
- 6. Sorpresa Extensions Sorpresa North, Quartzite Hill, Fifield Lead, Southern Gravity, Red Mist
- 7. **Conceptual** Jack's Lookout, Gravity Gradient, Raggatt Volcanics, Glen Iris,

Work programs are at various stages of development on the prospects.

Company Strategy

The Company has been committed to pursue a *prospect portfolio strategy* of developing the regional prospects at Fifield to suitable stages, in parallel with the Sorpresa project area to achieve outcomes as follows:

- Enhance and highlight the Fifield district's appeal to deliver more discoveries within 6km radius of Sorpresa
- Metals being pursued include Gold, Silver, Platinum and Base Metals
- Ensure the Company has the opportunity to make the best discoveries possible in its prospect portfolio
- Continue discovery growth at Sorpresa, looking for important contributions in the next phases of drilling
- ☐ Grow the maiden resource at Sorpresa (23 Dec 2014), currently published as inferred and indicated comprising 6.4Mt for 7.9Moz of silver and 125kOz of gold (at 0.5g/t Au & 25g/t Ag cutoff)
- Examine economic potential, as appropriate to the stage of the project area

Competent Persons Declarations

The information in the report to which this statement is attached that relates to Exploration and Resource Results is based on information reviewed and compiled by Colin Plumridge who is deemed to be a Competent Person and is a Member of The Australasian Institute of Mining and Metallurgy.

Mr Plumridge has over 45 years' experience in the mineral and mining industry. Mr Plumridge is employed by Plumridge & Associates Pty. Ltd. and is a consulting geologist to the Company. Colin Plumridge has sufficient experience that is relevant to the style of mineralisation and type of deposit under consideration and to the activity being undertaken to qualify as a Competent Person as defined in the 2012 Edition of the 'Australasian Code for Reporting of Exploration Results, Mineral Resources and Ore Reserves'. Colin Plumridge has previously consented to the inclusion of the matters based on the information in the form and context in which it appears.

Historic information and previously published material under 2004 JORC standard that is referenced in this report:

Historic information provided is extracted from the reports entitled and listed in the table below created on the dates shown and is available to view additionally on the Company Website at hyperlink: <u>ASX Announcements</u>. The company confirms that it is not aware of any new information or data that materially affects the information included in the original market announcements. The relevant JORC table to those results is published with each report.

In addition, the Company confirms that the form and context in which the Competent Person's findings are presented have not been materially modified from the original market announcements which operated under the 2004 JORC reporting requirements. Mr Colin Plumridge as a Competent Person consented to the inclusion in the original reports in the form and context in which each appeared, please refer to the Competent Persons declaration above for additional information.

_Table 1 Dates and Hyperlinks for previously referred to results in this report

ASX March 30th 2012 Coherent Gold geochemistry at Yoes Lookout Confirmed – Fifield NSW

ASX September 17th 2012 First Gold Sections Created at Sorpresa Project, Fifield NSW
ASX June 13 th 2012 <u>High Grade Gold Intersection Sorpresa Project – Fifield NSW</u>
ASX July 26 th 2012 <u>Successful Intersections at Sorpresa Gold Project</u>
ASX October 10 th 2012 <u>Highest Gold and Silver Grades seen to date at Sorpresa Project</u>
ASX December 18 th 2012 Sorpresa Project Produces More Encouraging Results
ASX March 27 th 2013 <u>Additional Assays at Sorpresa Gold Project</u>
ASX June 13 th 2013 Further Positive RC Drilling Results at Sorpresa Project
ASX July 17 th 2013 <u>Diamond Drilling Reveals Bonanza Grade of 1m @ 114g/t Au</u>
ASX October 21st 2013 Results Confirm Extensions of Gold and Silver at Sorpresa Project
ASX December 20 th 2013 <u>High Grade Silver extensions continue at Roadside</u>
ASX February 14 th 2014 Gold Intersections Confirm New Intersections at Sorpresa
ASX May 16 th May 2014 4,000m RC Drilling Program at Sorpresa Project - Regional Intersection 2m @ 9.11g/t Gold
ASX May 30 th May 2014 Drilling Update and 3D Exploration Model for Sorpresa Project - 2m @ 7.49g/t Gold intersected

ASX August 26th 2014 <u>Sorpresa Gold and Silver Mineralisation Extended at Fifield, NSW</u>
ASX November 28th 2014 Encouraging Gold Results Intersected in New Shallow Oxide Position at Sorpresa

ASX August 18th 2014 New High Grade Rock Chip Results up to 23g/t Au at Fifield NSW

ASX July 23rd 2014 Encouraging Regional Rock Chip Results up to 13.7g/t Gold, Fifield NSW

ASX December 8th 2014 <u>High Grades Intersected in Sorpresa Resource Definition Drilling</u>

ASX December 23rd 2014 Sorpresa Maiden Resource Fifield NSW - 6.4Mt for 125kOz of gold and 7.9Moz of silver

ASX January 30th 2015 <u>December Quarter Exploration Report</u>

ASX February 20th 2015 Sorpresa RC Drilling Assays Finalised, New RC Drilling underway to extend mineralisation

ASX February 23rd 2015 Gold Intersections confirmed from Surface at Carlisle, Fifield NSW

ASX 23rd March 2015 Encouraging Results including 2m @ 10.09g/t Gold Intersected at Sorpresa

ASX 13th April 2015 Skarn style mineralisation intersected with Copper Anomalism at Yoes Lookout Prospect

Table 3: JORC Code Reporting Criteria

Section 1 Sampling Techniques and Data

Criteria	JORC Code explanation	Commentary
Sampling techniques	specialised industry standard measurement tools appropriate to the minerals under investigation, such as down hole gamma	RC Samples are collected at 1m intervals from the cyclone in plastic bags. RAB Samples are collected at 1m intervals from the cyclone in plastic bags. 1 metre intervals are sampled from all Auger holes within in situ weathered basement geology. Nominal 2 kg samples are collected at the drill rig. Rock Chips samples are a mix of float, sub crop & outcrop (identified in results table).
		Industry standard QAQC protocols with insertion of certified reference samples, blank samples and field duplicates are included every 50, 51 and 52nd sample respectively.
	Aspects of the determination of mineralisation that are Material to the Public Report. In cases where 'industry standard' work has been done this would be relatively simple (e.g. 'reverse circulation drilling was used to obtain 1 m samples from which 3 kg was pulverised to produce a 30 g charge for fire assay'). In other cases more explanation may be required, such as where there is coarse gold that has inherent sampling problems. Unusual commodities or mineralisation types (e.g. submarine nodules) may warrant disclosure of detailed information.	RC Hole collars are surveyed using a Garmin GPS, and Trimble DGPS. Downhole surveying in RC hole is conducted every 20m open hole, and where required every 50m in-rod using stainless steel rods. All other drill and sample locations are surveyed using Garmin GPS.
Drilling techniques	Bangka, sonic, etc) and details (e.g. core diameter, triple or standard tube, depth of	Reverse Circulation conducted using face sampling hammer (119mm diameter). RAB drilling conducted using blade bit (100mm diameter). Auger drilling conducted by trailer mounted hydraulic driven auger rig with nominal hole diameter of 100mm.

Criteria	JORC Code explanation	Commentary
Drill sample recovery	 Method of recording and assessing core and chip sample recoveries and results assessed. 	Poor sample recoveries are noted during logging with percentage estimates. These are compared to results.
	recovery and ensure representative nature of the samples.	RC samples are visually checked for recovery, moisture and contamination. A cyclone and riffle splitter (for RC) are used to provide a uniform sample and these are routinely cleaned. The hole is blown out at the beginning of each rod to remove excess water, plus autoblow downs, to maintain dry sample. Auger and RAB samples are visually checked for recovery and up hole contamination. Auger and RAB drilling not conducted below the water table.
	 Whether a relationship exists between sample recovery and grade and whether sample bias may have occurred due to preferential loss/gain of fine/coarse material. 	In RC drilling occasional poor sample recovery and also wet samples occur however close examination and comparison to results showed that there is no identifiable bias in the results associated with these samples.
Logging	 Whether core and chip samples have been geologically and geotechnically logged to a level of detail to support appropriate Mineral Resource estimation, mining studies and metallurgical studies. 	Geological logging of drill chips records colour, grainsize, lithology, alteration, mineralisation and veining including percentage estimates along with moisture content. Drill samples are sieved, logged and placed into chip trays.
	quantitative in nature. Core (or costean,	Geological logging of drill chips is qualitative by nature, drill chip trays are retained for future reference.
	 The total length and percentage of the relevant intersections logged. 	All metres drilled are logged
Sub-sampling techniques and sample preparation	· If core, whether cut or sawn and whether quarter, half or all core taken.	No core reported in this release

Criteria	JORC Code explanation	Commentary
Sub-sampling techniques and sample preparation continued.	· If non-core, whether riffled, tube sampled, rotary split, etc and whether sampled wet or dry.	Reported RC results have been riffle split. Lower priority RC intervals are speared samples and if found to be anomalous will be subsequently riffle split and re-assayed. Wet samples are not put through riffle splitter but homogenized and subsampled using small spear. Sample returned from 1 metre RAB interval is homogenized and speared and composited and maximum composite interval within significant intersection is provided with result. Sample returned from 1 metre auger interval is homogenized in collection tray and speared. All RAB and Auger samples were dry. Rock Chips are sawn in half with half submitted for analysis.
	For all sample types, the nature, quality and appropriateness of the sample preparation technique.	Sub-samples obtained from riffle splitting are submitted as 1m intervals or composited to 2m (equal weights) to produce a bulk 2kg sample, subsamples of occasional wet metres are composited similarly. Lower priority zones are speared and composited on 4m intervals. The homogenization and spearing method is typical for sampling RAB and auger returns and QAQC results identify that the methods used are appropriate to the style of mineralisation.
	Quality control procedures adopted for all sub-sampling stages to maximise representivity of samples.	Industry standard QAQC protocols with insertion of certified reference samples, blank samples and field duplicates are included every 50, 51 and 52nd sample respectively. No wet samples are put through the riffle splitter which is checked between samples and cleaned (when necessary) between samples. Equal weights (estimated from equal volumes) are collected for composited intervals.
	Measures taken to ensure that the sampling is representative of the in situ material collected, including for instance results for field duplicate/second-half sampling.	QAQC results of field duplicate analysis identify that the methods used are appropriate to the style of mineralisation.
	 Whether sample sizes are appropriate to the grain size of the material being sampled. 	QAQC results of field duplicate analysis identify that the methods used are appropriate to the style of mineralisation.

Criteria	JORC Code explanation	Commentary
Quality of assay data and	· The nature, quality and	Reported RC samples are dispatched to ALS
laboratory tests	appropriateness of the assaying	Laboratories with Au determined by Au_AA26.
	and laboratory procedures used	
	and whether the technique is considered partial or total.	RAB and Auger samples are dispatched to ALS Laboratories with Au determined by fire assay methods Au-AA22 (or PGM-ICP24) which returns Au to 2ppb (or 1 ppb) respectively, PGM-ICP24 includes Pt to 5 ppb and Pd to 1 ppb on a 50g charge. Selected auger samples were also submitted for full suite
		multi-element analysis are via Four Acid Digest method ME-MS61.
		Rock chip samples are submitted to ALS Laboratories for Au via Fire Assay method Au-AA22 to 2 ppb and full suite multi-element analysis are via Four Acid Digest method ME-MS61.
		Fire Assay analysis for gold and Four Acid digest for multielement analysis are considered as total techniques in the absence of coarse metal. Screen Fire Assay for gold is considered as total technique
		when coarse gold is present.
	· For geophysical tools, spectrometers, handheld XRF	All significant results reported from NATA accredited laboratory.
	instruments (fpXRF), etc, the parameters used in determining the analysis including instrument	Handheld XRF (fpXRF) (Olympus Delta50) is used to determine sample character and type applied to 1m riffle split or composite. All data is collected using a
	make and model, reading times, calibrations factors applied and	30 seconds reading time for each of the 3 beams in soil mode. XRF analysis is typically applied to a single
	their derivation, etc.	point on the sample bag of interest. Results may be cross checked with additional XRF readings, including further subsamples. The known limitations of XRF, particularly element strengths and weaknesses, are considered. XRF is a scoping and order of magnitude tool, the Company is an expert user of XRF. Trends
		and comparisons in XRF readings are examined. Laboratory assays may be sought for further validation. XRF results are considered as guidance for subsequent laboratory assay
	 Nature of quality control procedures adopted (e.g. standards, blanks, duplicates, external laboratory checks) and 	Reviews of internal QAQC results has shown that the field sampling, riffle splitting compositing methods used are appropriate to the mineralisation being tested. External laboratory analysis of "umpire"
	whether acceptable levels of accuracy (i.e. lack of bias) and precision have been established.	samples confirm results from the primary laboratory.

Criteria	JORC Code explanation	Commentary
Verification of sampling	· The verification of significant	All reported intersections are independently
and assaying	intersections by either independent or	reviewed by 2 company personnel
	alternative company personnel.	
	· The use of twinned holes.	Hole Twinning when used, is reported.
	Documentation of primary data, data entry procedures, data verification, data storage (physical and electronic) protocols.	Primary field data is captured electronically using established templates. Assay data from laboratory is merged and loaded into Access based database after passing QAQC checks. Database audit of loaded batches is conducted on a monthly basis.
	· Discuss any adjustment to assay data.	"<" values are converted into "-" values and for geochemical analysis results returning less than detection are ascribed to half the detection limit.
Location of data points	 Accuracy and quality of surveys used to locate drill holes (collar and down- hole surveys), trenches, mine workings and other locations used in Mineral Resource estimation. 	Drill collars are located using handheld Garmin GPS and are RC collars are picked up by a Trimble Differential GPS. Downhole digital multi-shot surveys are conducted every 20m, open hole where practical, or in stainless steel rods every 50m.
	Specification of the grid system used.	GDA94 zone55
	 Quality and adequacy of topographic control. 	Collar elevation data from digital terrain model derived from detailed ground gravity survey DGPS data used as an interim measure prior to DGPS pick up of collar location. Other elevation data sourced from handheld GPS.
Data spacing and distribution	Data spacing for reporting of Exploration Results.	RC Exploration was on nominal 80 X 100m grid down to 40 X 40m grid and then down to 20 X 20m grid, or as described. RAB exploration conducted on traverses with coverage on 60 ° dipping holes. Auger exploration currently on a nominal 100 X 20m grid. Rock Chip samples not on a defined grid pattern.

Criteria	JORC Code explanation	Commentary
Data spacing and	· Whether the data spacing and	The nominal RC exploration grid is
distribution continued.	distribution is sufficient to establish the degree of geological and grade continuity appropriate for the Mineral Resource and Ore Reserve estimation procedure(s) and classifications applied.	deemed adequate to identify mineralisation envelopes which are infilled as appropriate. The RAB hole spacing and nominal auger exploration grid are deemed most suitable to identify mineralisation at a scale of interest to the company. This is adequate to establish continuity in this environment however closer spaced drilling may be warranted in certain locations for further definition.
	· Whether sample compositing has been applied.	Compositing conducted at 2 and 4 meter intervals in RAB and RC samples. Equal weights from each 1 meter interval are used to ensure that the composite adequately represents the intervals sampled. The equal weights are estimated from equal volume measure used when subsampling. Auger samples are taken on 1 metre intervals.
Orientation of data in relation to geological structure	 Whether the orientation of sampling achieves unbiased sampling of possible structures and the extent to which this is known, considering the deposit type. 	Current observations do not suggest a bias in sampling from the drilling orientation.
	 If the relationship between the drilling orientation and the orientation of key mineralised structures is considered to have introduced a sampling bias, this should be assessed and reported if material. 	The drilling orientation is designed to intercept the mineralisation orthogonally where known.
Sample security	 The measures taken to ensure sample security. 	Sample identification is independent of hole identification. Samples are stored in a secure on- site location, under supervision and transported to ALS Orange NSW via Rimfire personnel or licensed couriers.
Audits or reviews	 The results of any audits or reviews of sampling techniques and data. 	Internal reviews of QAQC data has shown that the field sampling, riffle splitting and compositing methods used are appropriate to the mineralisation being tested.

Section 2 Reporting of Exploration Results

Criteria	JORC Code explanation	Commentary
Mineral tenement and land tenure status	partnerships, overriding royalties,	Reported results all from 100% Rimfire Pacific Mining NL tenements at Fifield NSW, which may include EL5534, EL6241, EL7058, EL7959, EL5565, MC(L)305, MC(L)306. All samples were taken on Private Freehold and / or Common Land (prescribed for mining). No native title exists. The land is used primarily for grazing and cropping.
	The security of the tenure held at the time of reporting along with any known impediments to obtaining a license to operate in the area.	The tenement is in good standing, and all work is conducted under specific approvals from NSW Trade and Investment, Mineral Resources.
Exploration done by other parties	· Acknowledgment and appraisal of exploration by other parties.	Recent systematic exploration (1980 onwards) has been conducted by Ausplat Minerals NL in JV with Golden Shamrock Mines Ltd and Mount Gipps Ltd, Titan Resources and also Helix Resources and Black Range Minerals NL. Prior to this Exploration for various metals in the Fifield area has been conducted by a number of companies since the late 1960's including Anaconda, CRA Exploration Pty Ltd, Platina Developments NL, Mines Search Pty Ltd, Broken Hill Proprietary Company Ltd, Mt Hope Minerals and Shell.
Geology	 Deposit type, geological setting and style of mineralisation. 	The mineralisation currently being pursued at Sorpresa appears to have many similarities with typical carbonate base metal epithermal gold style, in a Siluro Devonian back arc basin setting. Other mineralisation styles include sediment and greenstone hosted orogenic gold and VMS.
Drill hole Information	A summary of all information material to the understanding of the exploration results including a tabulation of the following information for all Material drill holes: easting and northing of the drill hole collar elevation or RL (Reduced Level – elevation above sea level in metres) of the drill hole collar	Plans showing location of drill holes and also location of significant results and interpreted trends are provided in the figures of report. Any new significant RC results are provided in tables within the report. Any new significant RAB results are provided in tables in within the report.

Criteria	JORC Code explanation	Commentary
Drill hole Information Continued.	dip and azimuth of the hole down hole length and interception	Any new significant rock chip results are provided in tables within the report.
	depth	Any new significant Auger results are provided in figures within the report.
	If the exclusion of this information is justified on the basis that the information is not Material and this exclusion does not detract from the understanding of the report, the Competent Person should clearly explain why this is the case.	Information is provided in significant results tables.
Data aggregation methods	 In reporting Exploration Results, weighting averaging techniques, maximum and/or minimum grade truncations (e.g. cutting of high grades) and cut-off grades are usually Material and should be stated. 	No averaging or cut-off values are applied to auger or rock chip results. Only significant RAB results >0.1g/t Au are reported using thickness weighted average for intervals with < or = 2m internal dilution. For RC results thickness weighted averages are reported for all intervals. Reported intervals are calculated using ≥ 0.1g/t Au and or ≥ 10g/t Ag cut off and ≤ 2m Internal Dilution.
	· Where aggregate intercepts incorporate short lengths of high grade results and longer lengths of low grade results, the procedure used for such aggregation should be stated and some typical examples of such aggregations should be shown in detail.	High grade intervals within in larger intersections are reported as included intervals and noted in results table. Aggregation utilises thickness weighted mean calculations.
	 The assumptions used for any reporting of metal equivalent values should be clearly stated. 	Metal equivalents are not reported.
Relationship between mineralisation widths and intercept lengths	 These relationships are particularly important in the reporting of Exploration Results. 	Drill holes are designed to intersect the plane of mineralisation (where this is known) at 90° so that reported intersections represent true thickness.
	mineralisation with respect to the drill hole angle is known, its nature	All intersections are subsequently presented as downhole lengths. If down hole length varies significantly from known true width then appropriate notes are provided.

Criteria	JORC Code explanation	Commentary
Diagrams	Appropriate maps and sections (with scales) and tabulations of intercepts should be included for any significant discovery being reported These should include, but not be limited to a plan view of drill hole collar locations and appropriate sectional views.	Refer to Figures
Balanced reporting	 Where comprehensive reporting of all Exploration Results is not practicable, representative reporting of both low and high grades and/or widths should be practiced to avoid misleading reporting of Exploration Results. 	This information is provided in results Table.
Other substantive exploration data	meaningful and material, should be	There is currently no other substantive exploration data that is meaningful and material to report.
Further work	The nature and scale of planned further work (e.g. tests for lateral extensions or depth extensions or large-scale step-out drilling). Diagrams clearly highlighting the areas of possible extensions, including the main geological interpretations and future drilling areas, provided this information is not commercially sensitive.	Further work is discussed in the document in relation to the exploration results. Refer to Figures