



Friday, 28th November 2014 Company Announcement Office Australian Securities Exchange rimfire pacific mining nl a.c.n. 006 911 744

ASX Code "RIM"

Exchange Tower Suite 411, 530 Little Collins Street Melbourne Victoria Australia. 3000

T 61 3 9620 5866 F 61 3 9620 5822 E rimfire@rimfire.com.au W www.rimfire.com.au

Encouraging Gold Results Intersected in New Shallow Oxide Position at Sorpresa

Rimfire Pacific Mining NL (ASX:RIM) ("Rimfire" or "The Company") is pleased to report highly encouraging gold results have been returned from a 12 hole, 1,004m RC drilling program at "the Gap" target area within the Sorpresa mineralized system, (Figure 1, Table 2) located at Fifield NSW.

The drilling program successfully intersected a new gold area in a previously undrilled 'gap' north east of mineralization at Trench 31 and south west of the Boundary Gate area. These results are being incorporated into the resource estimation model, currently under construction and near completion.

Further drilling is warranted to determine the extent of this new gold position. This recent drilling was conducted on a conceptual Induced Polarization (I.P.), Magnetic, and Gravity target, and re-affirms the view that geophysics is an important guiding tool into the Sorpresa system. Additional geophysical features await testing at Sorpresa.

Highlights

☐ **Fi 0463**: **9m @ 1.88g/t Au,** from 43m,

Incl. **2m @ 6.45g/t Au** from 46m.

Fi 0467: 9m @ 1.13g/t Au, from 27m,

Incl. **1m @ 7.49g/t Au** from 33m.

Fi 0471: 8m @ 0.55g/t Au, from 16m,

Incl. 3m @ 1.20g/t Au from 21m.

☐ Fi 0472 10m @ 0.93g/t Au, from 31,

Incl. 1m @ 3.87 g/t Au from 34m.



Drilling at the "Gap" within Sorpresa

- Geophysics was an important basis for target definition in the "Gap"
- ☐ Mineralisation is open and in the shallow oxide zone, in the "typical" Sorpresa position
- Further drilling along strike and down dip is being designed.

Executive Chairman, John Kaminsky stated:

"The results at the "Gap" location again demonstrate the capacity of the Sorpresa mineralized system to provide extension and continuity just north of the Trench 31 area, which now represents a new area for the gold mineralization. These extra results will be incorporated into the revised resource model for Sorpresa.

"What I find encouraging in the results, is they occur in the shallow oxide zone, provide some width, begin to link the main strike line of Sorpresa at that location and remains open towards Trench 31.

"We have long noted the importance of geophysics in providing potential clues to the locations to be tested for extensions of the mineralized areas at Sorpresa. So it was satisfying to use the geophysics as a successful guide and generate these new gold intersections. We intend to continue this approach over time by testing the numerous geophysical features within and adjacent to the Sorpresa system.

"This short drill program confirms our view that resource and discovery growth opportunities remain dynamic at Sorpresa providing potential upside for the Company to go beyond the soon to be announced Maiden resource estimate. New concepts to the south and west of Trench 31 for additional oxide extensions will be tested with new auger drilling programs shortly.

"In addition, the RC twin drill program being conducted currently has completed 5 holes and we look forward to finalising this program and providing these results into the maiden resource assessment as soon as possible.

"Also, we have completed the bulk testing for the specific gravity (SG) at Sorpresa and this information will now be used for tonnage estimates within Sorpresa for the resource estimation.

"Shortly we will proceed to regional prospect drilling at Carlisle in what should be an exciting first pass drill program at that location. We are looking to build our discovery inventory in the regional work over the next 12 months also.

"The Company is generating considerable activity at this time, with good potential upside as we head towards the end of the year. We look forward to reporting these outcomes as they unfold over the next few weeks, particularly as we draw closer to the announcement of our maiden mineral resource."

Additional Commentary on the "Gap" location Drill Results within Sorpresa

The recent drilling program targeted an area of structural complexity interpreted from aeromagnetic imagery and I.P. resistivity under shallow transported cover which rendered surface geochemical sampling techniques unreliable. A prominent gravity high anomaly, which elsewhere along the Sorpresa Trend is remarkably coincident with mineralization, was also targeted in 'the Gap' (Figure 2). Potential northern strike extensions to mineralization already defined at Trench 31 were targeted on three possible strike orientations, as well as interpreted southern strike extensions of mineralization at Boundary Gate.

RC drilling intersected variable grade mineralization in ten out of the twelve holes (Table 2), encouragingly the thickness of mineralization in the best intersections remains consistent, enveloping narrower higher grade intervals. The mineralization was intersected underneath the same rhyolite to rhyo-dacite porphyry sill observed elsewhere across Sorpresa, with both mineralization and the sill dipping to the East at approximately 37 degrees. Scope exists to continue to track the mineralization down dip and along strike, especially south-west towards Trench 31. These results are being included in the impending resource model for resource estimation.

The potential for extension and resource growth beyond the currently identified Sorpresa resource boundaries, whilst still at shallow levels are evidenced in these latest results.

ABOUT RIMFIRE PACIFIC MINING

Rimfire Pacific Mining is an ASX listed (code: RIM) resources exploration company that has its major emphasis focused at Fifield in central NSW, located within the Lachlan Transverse Zone (LTZ).

In 2010 the Company delivered a greenfields gold and silver discovery, named "Sorpresa", in the Fifield district. Subsequent exploration has provided evidence that the "Wider Sorpresa Area" is now considered a significant gold mineralized system of some promise. The gold is predominantly native gold.

Best gold and silver intersections achieved from the period mid-2012 to the current date on the Sorpresa Project area with locations shown include¹:

14m @ 21.9g/t Au plus 6m @ 93g/t Ag Trench 31 14m @ 24.4g/t Au plus 26m @ 155g/t Ag Roadside 10m @ 535g/t Ag plus 1.0g/t Au Roadside 20m @ 230g/t Ag Roadside North 1m @ 114g/t Au plus 1m @ 33g/t Ag **Boundary Gate East** 16m @ 5.32g/t Au plus 20m @ 81g/t Ag Roadside 4m @ 21.9g/t Au Join Up 26m @ 90g/t Ag plus 26m @ 0.37g/t Au Roadside

The current main Sorpresa Strike line containing gold and silver mineralization is approximately 1.5km in length and is at various stages of further discovery extension drilling.

The Company has now established multiple project areas of importance involving hard rock Gold (Au), Silver (Ag), Platinum (Pt) and Base Metal within a 6km radius of the Sorpresa discovery covering an extensive prospective 35km² area at Fifield, which is part of the contiguous 313km² tenement position held.

¹ Please refer to Table 1: **Dates and Hyperlinks for previously referred to results in this report**

The latest presentations on the Company are at hyperlinks:

<u>Rimfire Exploration Presentation - AGM 14 November 2014</u>
Exploration Industry Presentation and Rimfire Benchmarking - AGM 14 November 2014

A 3D Exploration Model, as at May 2014, depicting gold mineralization at Sorpresa with a description of the recent RC drill program goals is available as a *video by hyperlink: Click Here.*

Regional Prospects within 6km Radius of Sorpresa Project Area at Fifield

Prioritized current prospects and targets within 6kms of Sorpresa are being systematically assessed. Rimfire interprets a rift basin setting at Fifield, Back Arc to the World Class Macquarie Arc, and traversed by the crustal scale Lachlan Transverse Zone (LTZ) is host to multiple styles of significant mineralization, with combined multimillion ounce gold equivalent potential. To date approximately **25 targets are revealed**.

Figure 3 shows the location and setting for these prospects which are grouped into 7 manageable "Target Domains", for gold and base metals, in terms of their logistical, spatial, deposit style and exploration stage;

- 1. Sorpresa (Carbonate Base Metal Epithermal Au/Ag) Roadside North, Roadside, Original Sorpresa
- 2. Sorpresa (Carbonate Base Metal Epithermal Au) Join-Up, Boundary Gate, Boundary Gate East, Trench 31
- **3. Eclipse Trend (Au-VMS / Epithermal)** McConnell's, Transit, Eclipse North, Eclipse, Eurimbla, Golden Chrome, Roseneath, Watt's Lane, Carlisle.
- 4. Yoes Lookout (Skarn and Structurally controlled Greenstone and Sediment hosted Au)
- 5. Orogenics (Structurally controlled Greenstone and Sediment hosted Au)- Golden Green, Golden Green South, Twin Shafts, Rabbit Hill, Golden Green East.
- 6. Sorpresa Extensions Sorpresa North, Quartzite Hill, Fifield Lead, Southern Gravity, Red Mist
- 7. Conceptual Jack's Lookout, Gravity Gradient, Raggatt Volcanics, Glen Iris,

Work programs are at various stages of development on the prospects.

Ranked Prospect Portfolio at Fifield NSW

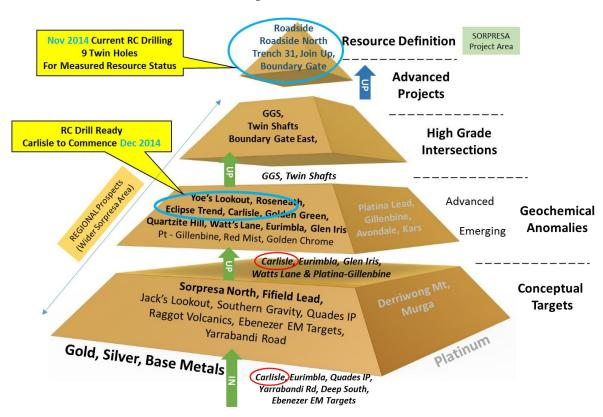


Table of Comparison of more Advanced Prospects v	within 6km Radius of Sorpresa Projects
--	--

Location	Rock Chip g/t Au	Typical Soil ppb Au	Typical Auger ppb Au	Anomaly Length	RC Drill Au g/t	Open	Other	Historic Workings
Sorpresa	8.8	10~50	20~1,000	1.5km	14 @ 24.4	yes	IP/Gravity	Minor
Yoes Lookout	3.4	10~300	20~1,000	1.7km	N/A	yes	Magnetic Feature	No
Eclipse	18.7	N/A	20~500	2.2km	N/A	yes	Ag	Minor
Golden Green Group	8.1	N/A	10~100	0.5km	2m @ 9.11	yes	Mafic host?	Yes
Roseneath	3.7	8~300	15~80	0.8km	N/A	yes	Sorpresa Style?	No
Carlisle	23.0	9~50	N/A	0.8km	N/A	yes	Magnetic Feature	Minor

Rimfire Prospect Pyramid illustrated at increasing stages of advancement from Conceptual targets, Emerging and Advanced Geochemical Anomalies, Prospects with High Grade intersections, and Advanced Targets at Sorpresa.

Company Strategy

The Company has been committed to pursue a *prospect portfolio strategy* of developing the regional prospects at Fifield to suitable stages, in parallel with the Sorpresa project area to achieve outcomes as follows:

- Enhance and highlight the Fifield district's appeal to deliver more discoveries within 6km radius of Sorpresa
- Metals pursued include Gold, Silver, Platinum and Base Metals
- Ensure the Company has the opportunity to make the best discoveries possible in its prospect portfolio
- ☐ Continue discovery growth at Sorpresa, looking for important contributions in the next phases of drilling
- Establish an initial resource at Sorpresa, to inferred, indicated in 2014 and measured in early 2015

Competent Persons Declarations

The information in the report to which this statement is attached that relates to Exploration Results is based on information compiled by Colin Plumridge and Darren Glover. Both gentlemen are deemed to be Competent Persons and are Members of The Australasian Institute of Mining and Metallurgy.

Mr Plumridge has over 40 years' experience in the mineral and mining industry. Mr Plumridge is employed by Plumridge & Associates Pty. Ltd. and is a consulting geologist to the Company. Colin Plumridge has sufficient experience that is relevant to the style of mineralization and type of deposit under consideration and to the activity being undertaken to qualify as a Competent Person as defined in the 2012 Edition of the 'Australasian Code for Reporting of Exploration Results, Mineral Resources and Ore Reserves'. Colin Plumridge has previously consented to the inclusion of the matters based on his historic information in the form and context in which it appears.

Mr Glover is employed by Rimfire Pacific Mining and has 18 years' experience in the mineral and mining industry. He has sufficient experience that is relevant to the style of mineralization and type of deposit under consideration and to the activity being undertaken to qualify as a Competent Person as defined in the 2012 Edition of the 'Australasian Code for Reporting of Exploration Results, Mineral Resources and Ore Reserves'. Mr Glover consents to the inclusion in the report of the matters based on his information in the form and context in which it appears.

Historic information and previously published material under 2004 JORC standard that is referenced in this report:

The information provided in "About Rimfire Pacific Mining" is extracted from the reports entitled and listed in the table below created on the dates shown and is available to view additionally on the Company Website at hyperlink: <u>ASX Announcements</u>. The company confirms that it is not aware of any new information or data that materially affects the information included in the original market announcement.

In addition, the Company confirms that the form and context in which the Competent Person's findings are presented have not been materially modified from the original market announcements which operated under the 2004 JORC reporting requirements. Mr Colin Plumridge was the Competent Person at that time and consented to the inclusion in the original reports in the form and context in which it appeared, please refer to the Competent Persons declaration above for additional information.

Table 1 Dates and Hyperlinks for previously referred to results in this report

Metal Prices

As at 26th November 2014, the trading prices (www.kitco.com) for metals in New York, closing Ask in USD were:

Gold	\$1,199/oz
Platinum	\$1,230/oz
Silver	\$16.64/oz

JOHN KAMINSKY Executive Chairman

Figure 1: Sorpresa Plan View, illustrating new RC drill results at 'the Gap' target, and location of resource defintion RC 'Twin" holes (in progress).

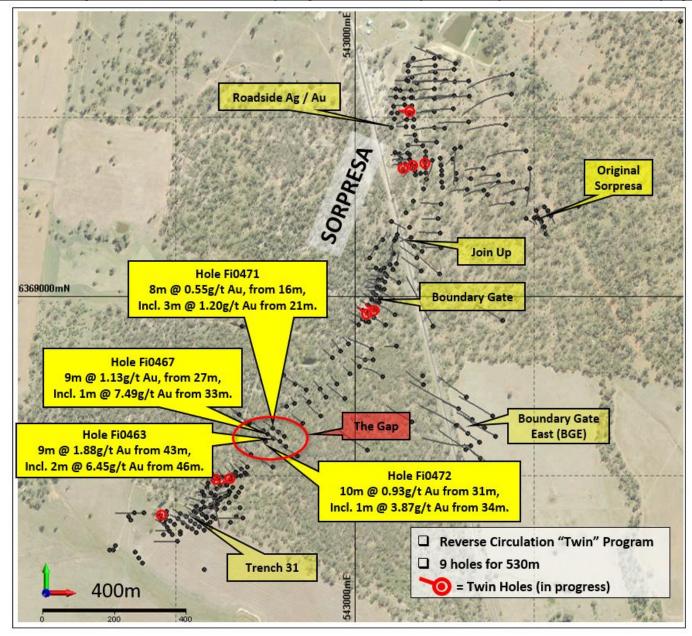


Figure 2: Plan view of RC drill holes at 'the Gap' on 1st Vertical Derivative Gravity Image highlighting the semi coincident gravity high anomaly with mineralisation at Trench 31, the Gap, and Boundary Gate.

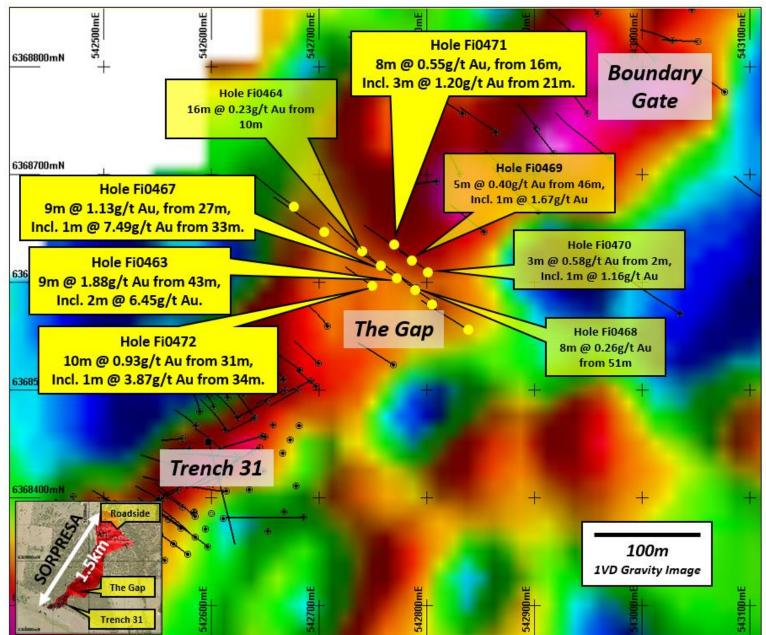


Figure 3: Fifield Prospect and Concept Map with Current RC Drilling Locations, and planned Drilling at Carlisle (December)

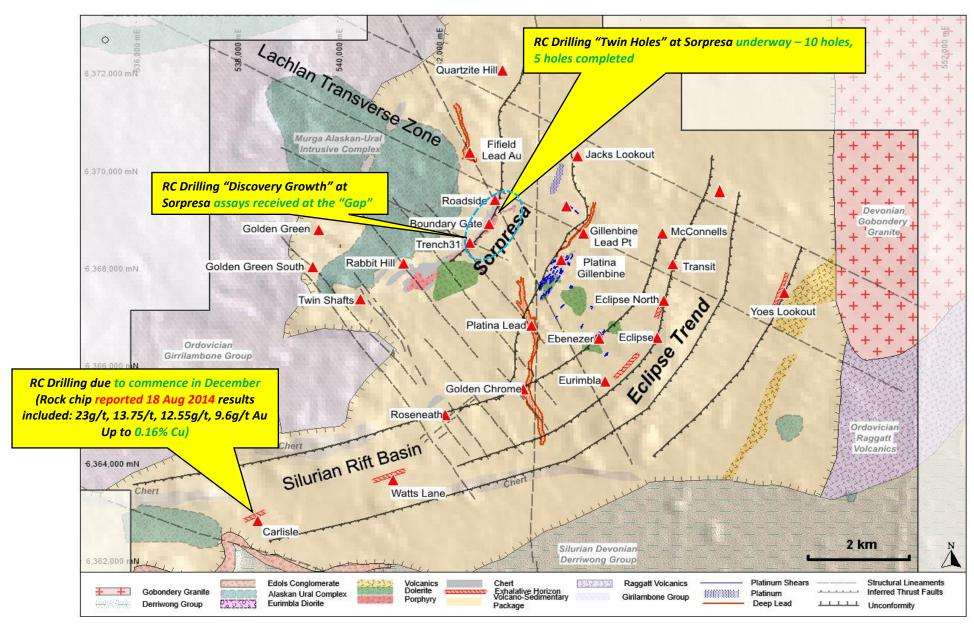


Table 2: Significant Intersections from recently completed 12 hole for 1,004m RC drilling program at 'the Gap'

Hole ID	Easting (m GDA94)	Northing (m GDA94)	Survey Method	RL (mAHD)	Dip (°)	GDA Azimuth (°)	Depth (m)	Drilling Type	Prospect	From (m)	To (m)	Down hole Length (m)	Au (g/t)
Fi0461	542840	6368558	GPS	290	-65	300	96	RC	Trench 31 north				NS
			* [Previously	release	d							
Fi0462	542807	6368581	DGPS	292	-65	305	81	RC	Trench 31 north	61	65	4	0.18
Fi0463	542772	6368604	DGPS	292	-65	305	75	RC	Trench 31 north	43	52	9	1.88
									incl.	46	48	2	6.45
Fi0464	542743	6368626	DGPS	292	-65	305	94	RC	Trench 31 north	10	26	16	0.23
									incl.	14	16	2	0.55
Fi0465	542705	6368646	DGPS	293	-65	305	99	RC	Trench 31 north	14	20	6	0.14
									and	30	40	10	0.19
									incl.	32	34	2	0.41
Fi0466	542676	6269671	DGPS	294	-65	305	99	RC	Trench 31 north				NS
F10400	342070	6368671	DGP3	294	-03	303	99	NC NC	Helich 31 horth				INS
Fi0467	542756	6368615	GPS	294	-65	305	66	RC	Trench 31 north	15	18	3	0.23
	0.2.00								and	27	36	9	1.13
									incl.	33	34	1	7.49
Fi0468	542791	6368592	GPS	294	-65	305	81	RC	Trench 31 north	51	59	8	0.26
									incl.	55	58	3	0.48
Fi0469	542786	6368622	GPS	294	-65	305	77	RC	Trench 31 north	46	51	5	0.40
									incl.	49	50	1	1.67
Fi0470	542803	6368609	GPS	294	-65	305	81	RC	Trench 31 north	2	5	3	0.58
F10470	342603	0300009	GF3	294	-03	303	01	NC NC	incl.	3	4	1	1.16
									mei.		7	-	1.10
Fi0471	542770	6368633	GPS	294	-65	305	81	RC	Trench 31 north	16	24	8	0.55
	3.2	355555	0.0			300			incl.	21	24	3	1.20
									and	30	38	8	0.18
Fi0472	542750	6368596	GPS	294	-65	305	74	RC	Trench 31 north	31	41	10	0.93
									incl.	34	35	1	3.87

Note: Intersections calculated on >0.1 g/t Au with <2m internal dilution.

Table 3: JORC Code Reporting Criteria

Section 1 Sampling Techniques and Data

Criteria	JORC Code explanation	Commentary
Sampling techniques	specialised industry standard measurement tools appropriate to the minerals under investigation, such as down hole gamma sondes, or handheld XRF instruments, etc).	from the cyclone in plastic bags.
		Industry standard QAQC protocols with insertion of certified reference samples, blank samples and field duplicates are included every 50, 51 and 52nd sample respectively.
	Aspects of the determination of mineralisation that are Material to the Public Report. In cases where 'industry standard' work has been done this would be relatively simple (e.g. 'reverse circulation drilling was used to obtain 1 m samples from which 3 kg was pulverised to produce a 30 g charge for fire assay'). In other cases more explanation may be required, such as where there is coarse gold that has inherent sampling problems. Unusual commodities or mineralisation types (e.g. submarine nodules) may warrant disclosure of detailed information.	RC Hole collars are surveyed using a Garmin GPS, and Trimble DGPS. Downhole surveying in RC hole is conducted every 20m open hole, and where required every 50m in-rod using stainless steel rods. All other drill and sample locations are surveyed using Garmin GPS.
Drilling techniques	Bangka, sonic, etc) and details (e.g. core diameter, triple or standard tube, depth of	Reverse Circulation conducted using face sampling hammer (119mm diameter). RAB drilling conducted using blade bit (100mm diameter). Auger drilling conducted by trailer mounted hydraulic driven auger rig with nominal hole diameter of 100mm.

Criteria	JORC Code explanation	Commentary
Drill sample recovery	 Method of recording and assessing core and chip sample recoveries and results assessed. 	Poor sample recoveries are noted during logging with percentage estimates. These are compared to results.
	 Measures taken to maximise sample recovery and ensure representative nature of the samples. 	RC samples are visually checked for recovery, moisture and contamination. A cyclone and riffle splitter (for RC) are used to provide a uniform sample and these are routinely cleaned. The hole is blown out at the beginning of each rod to remove excess water, plus autoblow downs, to maintain dry sample. Auger and RAB samples are visually checked for recovery and up hole contamination. Auger and RAB drilling not conducted below the water table.
	· Whether a relationship exists between sample recovery and grade and whether sample bias may have occurred due to preferential loss/gain of fine/coarse material.	In RC drilling occasional poor sample recovery and also wet samples occur however close examination and comparison to results showed that there is no identifiable bias in the results associated with these samples.
Logging	 Whether core and chip samples have been geologically and geotechnically logged to a level of detail to support appropriate Mineral Resource estimation, mining studies and metallurgical studies. 	Geological logging of drill chips records colour, grainsize, lithology, alteration, mineralisation and veining including percentage estimates along with moisture content. Drill samples are sieved, logged and placed into chip trays.
	 Whether logging is qualitative or quantitative in nature. Core (or costean, channel, etc) photography. 	Geological logging of drill chips is qualitative by nature, drill chip trays are retained for future reference.
	 The total length and percentage of the relevant intersections logged. 	All metres drilled are logged
Sub-sampling techniques and sample preparation	· If core, whether cut or sawn and whether quarter, half or all core taken.	No core reported in this release

Criteria	JORC Code explanation	Commentary
Sub-sampling techniques and sample preparation continued.	· If non-core, whether riffled, tube sampled, rotary split, etc and whether sampled wet or dry.	Reported RC results have been riffle split. Lower priority RC intervals are speared samples and if found to be anomalous will be subsequently riffle split and re-assayed. Wet samples are not put through riffle splitter but homogenized and subsampled using small spear. Sample returned from 1 metre RAB interval is homogenized and speared and composited and maximum composite interval within significant intersection is provided with result. Sample returned from 1 metre auger interval is homogenized in collection tray and speared. All RAB and Auger samples were dry. Rock Chips are sawn in half with half submitted for analysis.
	For all sample types, the nature, quality and appropriateness of the sample preparation technique	Sub-samples obtained from riffle splitting are submitted as 1m intervals or composited to 2m (equal weights) to produce a bulk 2kg sample, subsamples of occasional wet metres are composited similarly. Lower priority zones are speared and composited on 4m intervals. The homogenization and spearing method is typical for sampling RAB and auger returns and QAQC results identify that the methods used are appropriate to the style of mineralisation.
	Quality control procedures adopted for all sub-sampling stages to maximise representivity of samples.	Industry standard QAQC protocols with insertion of certified reference samples, blank samples and field duplicates are included every 50, 51 and 52nd sample respectively. No wet samples are put through the riffle splitter which is checked between samples and cleaned (when necessary) between samples. Equal weights (estimated from equal volumes) are collected for composited intervals.
	Measures taken to ensure that the sampling is representative of the in situ material collected, including for instance results for field duplicate/second-half sampling.	QAQC results of field duplicate analysis identify that the methods used are appropriate to the style of mineralisation.
	 Whether sample sizes are appropriate to the grain size of the material being sampled. 	QAQC results of field duplicate analysis identify that the methods used are appropriate to the style of mineralisation.

Criteria	JORC Code explanation	Commentary
Quality of assay data and	· The nature, quality and appropriateness	Reported RC samples are dispatched to ALS
laboratory tests		Laboratories with Au determined by Au_AA26.
		RAB and Auger samples are dispatched to ALS Laboratories with Au determined by fire assay methods Au-AA22 (or PGM-ICP24) which returns Au to 2ppb (or 1 ppb) respectively, PGM-ICP24 includes Pt to 5 ppb and Pd to 1 ppb on a 50g charge. Selected auger samples were also submitted for full suite multi-element analysis are via Four Acid Digest method ME-MS61.
		Rock chip samples are submitted to ALS Laboratories for Au via Fire Assay method Au-AA22 to 2 ppb and full suite multi- element analysis are via Four Acid Digest method ME-MS61.
		Fire Assay analysis for gold and Four Acid digest for multielement analysis are considered as total techniques in the absence of coarse metal. Screen Fire Assay for gold is considered as total technique when coarse gold is present.
	For geophysical tools, spectrometers, handheld XRF instruments, etc, the parameters used in determining the analysis including instrument make and model, reading times, calibrations factors applied and their derivation, etc.	All significant results reported from NATA accredited laboratory. Handheld XRF (Olympus Delta50) is used to determine sample type i.e. 1m riffle split or composite. All data is collected using a 30 seconds reading time for each of the 3 beams in soil mode.
	 Nature of quality control procedures adopted (e.g. standards, blanks, duplicates, external laboratory checks) and whether acceptable levels of accuracy (i.e. lack of bias) and precision have been established. 	Reviews of internal QAQC results has shown that the field sampling, riffle splitting compositing methods used are appropriate to the mineralisation being tested. External laboratory analysis of "umpire" samples confirm results from the primary laboratory.

Criteria	JORC Code explanation	Commentary
Verification of sampling	· The verification of significant	All reported intersections are independently
and assaying	intersections by either independent or	reviewed by 2 company personnel
	alternative company personnel.	
	· The use of twinned holes.	Hole Twinning is currently underway.
	Documentation of primary data, data entry procedures, data verification, data storage (physical and electronic) protocols.	Primary field data is captured electronically using established templates. Assay data from laboratory is merged and loaded into Access based database after passing QAQC checks. Database audit of loaded batches is conducted on a monthly basis.
	· Discuss any adjustment to assay data.	"<" values are converted into "-" values and for geochemical analysis results returning less than detection are ascribed to half the detection limit.
Location of data points	 Accuracy and quality of surveys used to locate drill holes (collar and down- hole surveys), trenches, mine workings and other locations used in Mineral Resource estimation. 	Drill collars are located using handheld Garmin GPS and are RC collars are picked up by a Trimble Differential GPS. Downhole digital multi-shot surveys are conducted every 20m, open hole where practical, or in stainless steel rods every 50m.
	Specification of the grid system used.	GDA94 zone55
	 Quality and adequacy of topographic control. 	Collar elevation data from digital terrain model derived from detailed ground gravity survey DGPS data used as an interim measure prior to DGPS pick up of collar location. Other elevation data sourced from handheld GPS.
Data spacing and distribution	Data spacing for reporting of Exploration Results.	RC Exploration currently on nominal 80 X 100m grid down to 40 X 40m grid and then down to 20 X 20m grid. RAB exploration conducted on traverses with coverage on 60 ° dipping holes. Auger exploration currently on a nominal 100 X 20m grid. Rock Chip samples not on a defined grid pattern.

Criteria	JORC Code explanation	Commentary
Data spacing and	· Whether the data spacing and	The nominal RC exploration grid is
distribution continued.	degree of geological and grade continuity appropriate for the Mineral Resource and Ore Reserve estimation procedure(s) and	deemed adequate to identify mineralisation envelopes which are infilled as appropriate. The RAB hole spacing and nominal auger exploration grid are deemed most suitable to identify mineralisation at a scale of interest to the company. This is adequate to establish continuity in this environment however closer spaced drilling may be warranted in certain locations for further definition.
		Compositing conducted at 2 and 4 meter intervals in RAB and RC samples. Equal weights from each 1 meter interval are used to ensure that the composite adequately represents the intervals sampled. The equal weights are estimated from equal volume measure used when subsampling. Auger samples are taken on 1 metre intervals.
Orientation of data in relation to geological structure	 Whether the orientation of sampling achieves unbiased sampling of possible structures and the extent to which this is known, considering the deposit type. 	Current observations do not suggest a bias in sampling from the drilling orientation.
	 If the relationship between the drilling orientation and the orientation of key mineralised structures is considered to have introduced a sampling bias, this should be assessed and reported if material. 	The drilling orientation is designed to intercept the mineralisation orthogonally where known.
Sample security		Sample identification is independent of hole identification. Samples are stored in a secure on-site location, under supervision and transported to ALS Orange NSW via Rimfire personnel or licensed couriers.
Audits or reviews	 The results of any audits or reviews of sampling techniques and data. 	Internal reviews of QAQC data has shown that the field sampling, riffle splitting and compositing methods used are appropriate to the mineralisation being tested.

Section 2 Reporting of Exploration Results

Criteria	JORC Code explanation	Commentary
Mineral tenement and land tenure status	partnerships, overriding royalties,	Reported results all from 100% Rimfire Pacific Mining NL tenements at Fifield NSW, which may include EL5534, EL6241, EL7058, EL7959, EL5565, MC(L)305, MC(L)306. All samples were taken on Private Freehold and / or Common Land (prescribed for mining). No native title exists. The land is used primarily for grazing and cropping.
	The security of the tenure held at the time of reporting along with any known impediments to obtaining a license to operate in the area.	The tenement is in good standing, and all work is conducted under specific approvals from NSW Trade and Investment, Mineral Resources.
Exploration done by other parties	· Acknowledgment and appraisal of exploration by other parties.	Recent systematic exploration (1980 onwards) has been conducted by Ausplat Minerals NL in JV with Golden Shamrock Mines Ltd and Mount Gipps Ltd, Titan Resources and also Helix Resources and Black Range Minerals NL. Prior to this Exploration for various metals in the Fifield area has been conducted by a number of companies since the late 1960's including Anaconda, CRA Exploration Pty Ltd, Platina Developments NL, Mines Search Pty Ltd, Broken Hill Proprietary Company Ltd, Mt Hope Minerals and Shell.
Geology	 Deposit type, geological setting and style of mineralisation. 	The mineralisation currently being pursued at Sorpresa appears to have many similarities with typical carbonate base metal epithermal gold style, in a Siluro Devonian back arc basin setting. Other mineralisation styles include sediment and greenstone hosted orogenic gold and VMS.
Drill hole Information	A summary of all information material to the understanding of the exploration results including a tabulation of the following information for all Material drill holes: easting and northing of the drill hole collar elevation or RL (Reduced Level – elevation above sea level in metres) of the drill hole collar	Plans showing location of drill holes and also location of significant results and interpreted trends are provided in the figures of report. Any new significant RC results are provided in tables within the report. Any new significant RAB results are provided in tables in within the report.

Criteria	JORC Code explanation	Commentary
Drill hole Information Continued.	dip and azimuth of the hole	Any new significant rock chip results are provided in tables within the report.
	down hole length and interception depth	Any new significant Auger results are provided in figures within the report.
	If the exclusion of this information is justified on the basis that the information is not Material and this exclusion does not detract from the understanding of the report, the Competent Person should clearly explain why this is the case.	Information is provided in significant results tables.
Data aggregation methods	 In reporting Exploration Results, weighting averaging techniques, maximum and/or minimum grade truncations (e.g. cutting of high grades) and cut-off grades are usually Material and should be stated. 	No averaging or cut-off values are applied to auger or rock chip results. Only significant RAB results >0.1g/t Au are reported using thickness weighted average for intervals with < or = 2m internal dilution. For RC results thickness weighted averages are reported for all intervals. Reported intervals are calculated using ≥ 0.1g/t Au and or ≥ 10g/t Ag cut off and ≤ 2m Internal Dilution.
	· Where aggregate intercepts incorporate short lengths of high grade results and longer lengths of low grade results, the procedure used for such aggregation should be stated and some typical examples of such aggregations should be shown in detail.	High grade intervals within in larger intersections are reported as included intervals and noted in results table. Aggregation utilises thickness weighted mean calculations.
	 The assumptions used for any reporting of metal equivalent values should be clearly stated. 	Metal equivalents are not reported.
Relationship between mineralisation widths and intercept lengths	 These relationships are particularly important in the reporting of Exploration Results. 	Drill holes are designed to intersect the plane of mineralisation (where this is known) at 90° so that reported intersections represent true thickness.
	If the geometry of the mineralisation with respect to the drill hole angle is known, its nature should be reported. If it is not known	All intersections are subsequently presented as downhole lengths. If down hole length varies significantly from known true width then appropriate notes are provided.

Criteria	JORC Code explanation	Commentary
Diagrams	 Appropriate maps and sections (with scales) and tabulations of intercepts should be included for any significant discovery being 	Refer to Figures
	reported These should include, but not be limited to a plan view of drill hole collar locations and appropriate sectional views.	
Balanced reporting		This information is provided in results Table.
Other substantive exploration data	meaningful and material, should be	There is currently no other substantive exploration data that is meaningful and material to report.
Further work	The nature and scale of planned further work (e.g. tests for lateral extensions or depth extensions or large-scale step-out drilling).	Further work is discussed in the document in relation to the exploration results.
	Diagrams clearly highlighting the areas of possible extensions, including the main geological interpretations and future drilling areas, provided this information is not commercially sensitive.	Refer to Figures