



18th December 2012 Company Announcements Platform Australian Securities Exchange rimfire pacific mining nl a.c.n. 006 911 744

Exchange Tower Suite 411 530 Little Collins Street Melbourne Victoria Australia. 3000

Telephone 61 3 9620 5866 Facsimile 61 3 9620 5822 e-mail: rimfire@rimfire.com.au website: www.rimfire.com.au

Sorpresa Project Produces More Encouraging Results Intersection of 2020g/t Silver in fresh rock coincident with IP anomaly

Assays are reported for the Sorpresa Gold and Silver Project, encompassing percussion **drilling of approx. 2,400m in 26 holes (Fi 217 to Fi 244),** focused on Roadside and Trench 31 SW locations. Every hole was mineralized, most with intersections of note. Refer to **Appendices** for all details.

The Silver dominant Roadside location and its new extensions are now confirmed as highly mineralized over an extensive area. The mineralization appears directly related to the known IP anomaly there.

<u>Su</u>	mmary of Key Results and Drilling Activities at Sorpresa
	At the Roadside location, drill hole Fi 241 has produced the highest grade intersection for Silver seen to date within the Sorpresa Project at any location, exceeding Fi 214 (previously reported 5th November)
	 10m @ 535g/t silver(Ag) ¹ from 70m, including 2m @ 2020g/t silver (Ag) AND 2m @ 351g/t Ag There is a coincident gold intersection of 10m @ 1.01g/t Au ² from 70m The intersection occurred in fresh rock within the projected IP chargeability response Hole 241 is located more than 100m east of hole Fi 214 All 8 holes drilled at Roadside East encountered mineralization, including the fresh rock zone Hole Fi 228 had the highest individual gold grade in this round of drilling 16m @ 5.32g/t Au from 36m, including 2m @ 38.2g/t Au AND 20m @ 81g/t Ag from 34m
	Northern Roadside located 300m North of hole Fi 214 represents an important new mineralization zone
	 Hole Fi 221 assayed 12m @ 394g/t silver (Ag) from 24m, including 2m @ 932g/t silver (Ag) AND 2m @ 580g/t Ag AND 2m @ 400g/t Ag
	 In total 7 new holes were drilled to test for mineralization associated with the IP anomaly and geochemistry Silver assays have confirmed previous field observations Associated gold credits were present, at grades, generally lower than 1g/t Au. Intersections were encountered in each hole and within the fresh rock zone for deeper drilling
	Cross sections of the assay results at the two Roadside locations reflect sizeable coherent mineralization shapes of significant thickness and length, open in direction
	Trench 31 (TR31) Location drill assays on the SE extensions provided further gold intersections
	 The best hole was Fi 217 with 8m @ 2.11g/t Au from 46m AND 10m @ 1.68g/t Au from 58m Hole Fi 236 provided a high grade of 2m @ 10.8g/t Au from 66m Sections will be developed at a later date, when time is available.
	Of the approx. 2,400m drilled and assayed every hole was mineralized, intersections below the base of oxidation were common in deeper drilling
	An <u>additional</u> 1,566m of Percussion Drilling has been completed, samples await dispatch for assay
	 Scout Discovery drilling on prospects north and south of Sorpresa was conducted Potentially important alteration minerals were noted in some holes to the South

Field observations (XRF) have identified mineralization intersections in this location

Drilling connecting Northern Roadside to Roadside area was done

¹ Ag was determined by aqua regia digest methods ME-ICP41 (<100ppm) and Ag-OG46 (>100ppm) on 50g subsample charge at ALS Laboratories

² Au was determined by fire assay method AA26 on 50g subsample charge with AAS finish at ALS Laboratories

The Executive Chairman, John Kaminsky, remarked:

"The Roadside location assays received in the current round of reporting confirm the important and expanding potential shown in this silver dominant part of the Sorpresa Project area.

As the best drill hole in the latest sequence, Fi 241 with 10m @ 535g/t silver (Ag) from 70m, including 2m @ 2020g/t silver (Ag), and located 100m to the east of hole Fi 214, demonstrates again that spectacular grade is available.

Based on positive soil and auger geochemistry, and observing that this was also coincident with the near surface position of the IP chargeability, the new Northern Roadside location (300m north of Fi 214) was seen as prospective for drilling. The results of the drilling exceeded our expectations, with silver in high grades and widths including Hole Fi 221 assaying 12m @ 394g/t silver (Ag) from 24m, including 2m @ 932g/t silver (Ag).

It has become obvious quite quickly at the Roadside location, that we now have a very extensive area growing rapidly, containing excellent grades, all in a greenfield with no prior workings. Gold and silver mineralization is present in the oxide zone and the fresh rock, with solid sections of good width, typically 20m or so, all aligned spatially to the large IP anomaly.

We have also just drilled a connecting series of holes between Roadside and Northern Roadside using fairly wide spacing. Field observation suggests all holes are mineralized, a number with likely intersections, based on XRF, so we await these assays in the New Year with great interest.

The year has finished on a very positive note, capping off a great period for the Company and we look forward to 2013 with eager anticipation."

The Head of Exploration, Colin Plumridge, expanded:

"Another spectacular round of drilling has been completed. Silver mineralization with gold credits is being encountered regularly, providing high quality intersections at Roadside and progress at Trench 31, albeit not the major focus of this latest round of drilling.

Whilst it is easy to simply focus on the excellent silver grades being seen, it should be noted that we again have some decent associated gold values, **including 2m @ 38.2 g/t Au in hole Fi 227.** We are seeing the silver and gold positions differ across Sorpresa, particularly at Roadside, and as we continue our work, we will gain a better understanding of the distribution of the two metals.

The latest Roadside drilling has provided an excellent preliminary test of the IP chargeability response in these areas, where the chargeability values trend closer to surface. Frankly, it is hard to imagine a much better outcome in these results. We are seeing a clear basis for chargeability, including graphite, pyrite and sulphide mineralization all associated with the key mineralization, including the fresh rock zone. This demonstrates the connection beyond reasonable doubt of the mineralization to the IP anomaly.

Whilst this is very encouraging, we still need to carefully explore the IP anomaly and meticulously and carefully locate the mineralization specifically within the IP anomaly and its area of influence. The IP response cannot be seen purely as a simple means to a seemless tracking of the mineralization, without continuing to work hard for the best positions for the mineralization to occur.

We still need to learn the lessons of how the gold and silver mineralization sits exactly with the IP anomaly on a wider scale, remembering that the anomaly is substantial in size, and the IP survey has by no means covered the target area for mineralization exhaustively. Nevertheless, we now have an important vector to pursue, and this will be factored into our planning.

You need to take careful note that the discovery at Northern Roadside in this round of drilling was progressed very rapidly, producing great results, essentially on a scout program. It was underpinned by excellent preliminary field work and modeling to the known IP response in that location. An outstanding outcome, and increases the prospective ground to the north of this new location, as well as making the connection to the original Roadside location. This all occurs just under your feet!

These results take the Company to another level. The IP is validated, there is no shortage of high grades of gold and silver from our drilling programs. The cross sections on the mineralization look substantial and coherent, with nice shape and accessibility indicated. The shapes and orientation we are seeing are in harmony with our 3D geological model, certainly at this stage.

In addition to the delineation work on the known mineralization, my discovery programs at various locations in the wider district will be rolling out during 2013, so I could not be more delighted with the year immediately past and the prospects looking forward. It will be a very exciting year."

Additional Comments on Recent Drilling in relation to the IP Anomaly

Drilling concentrated on extensions to the previously reported Roadside Location within the Sorpresa Project including testing of parts of the higher chargeable response (at shallow depths) from the IP survey conducted earlier in the year.

Metasediments were encountered with high sulphide content and also graphite both of which would produce highly chargeable responses from an IP survey. The sulphides are thought to be emplaced by a large hydrothermal event (although petrological study is required to confirm field observations). The gold and silver mineralization occupies a structurally controlled position in this rock mass containing sulphides and graphite.

The mineralization can be found within or on the periphery of the highly chargeable zone as it is likely part of the same hydrothermal event. (This is relevant to understanding what the greater untested higher chargeable IP response represents with respect to gold and silver mineralization.)

As already mentioned, extremely high grades of silver were encountered in drilling the targeted Roadside location mineralization extensions, that lead into the highly chargeable zone (East of Roadside). As mentioned, Fi 241 returned stunning silver grades of up to 2m @ 2,020 g/t of silver in association with lower (but significant) gold grades (10m @ 1.01 g/t Au). This drilling was identified down dip at around 250 metres from the mineralization that breaks surface at Roadside. The highest gold grade in this drilling round, Hole Fi 227 with 2m @ 38.2 g/t gold, is presented on a cross section between previously reported Fi 212 (which returned 2m @ 112 g/t gold) and hole Fi 241.

Drilling to the Northern Roadside area encountered further strong silver and significant gold mineralization and has extended the likely strike of the Roadside mineralization to over 300 metres. The drilling was conducted to test the shallowest IP response in vicinity of obviously mineralized outcrop, which was mapped recently and confirmed with geochemistry prior to drilling.

The two cross sections presented (Appendix 1A and 1B) show the position of the 14 mv/V chargeable response with respect to gold and silver mineralization. Noteworthy is that the mineralization encountered in the drilling does not occupy the central part of the peak IP response (this is not unusual), however, the dip trend of gold and silver mineralization appears to be closely associated with the dip trend of the IP response.

To summarise, the IP response identifies the area where the exploration focus will be likely greatly rewarded, acting as a vector on the mineralization position. The IP also provides clues to the potential strike and dip of the mineralization associated with the high IP chargeability.

The excellent results returned from limited drilling undertaken to date in this very small part of the entire IP response that is known, suggests that systematic drilling will translate into more successful mineralization intersections. However, the mineralization still needs to be located, so this requires further work and a continued solid exploration approach.

Recent Sorpresa Information Thread

The Company provides a **hyperlink thread** of the Sorpresa Gold Mineralisation area of recent ASX and video materials as follows. The thread provides important views previously expressed, that will assist the reader with understanding the Company's technical consideration and outlook for the work it is undertaking:

1. ASX November 22nd 2012 Presentation for 2012 AGM

- 2. ASX November 5th 2012 Best Silver Grades to Date Seen at Sorpresa Project Area
- 3. ASX October 10th 2012 Highest Gold and Silver Grades seen to date at Sorpresa Project
- 4. ASX September 17th 2012 First Gold Sections Created at Sorpresa Project New Assay Results
- 5. ASX August 31st 2012 New Gold in Soil Zones Located 4km South of Sorpresa
- 6. ASX July 31st 2012 Quarterly Exploration Activities June 2012
- 7. ASX July 26th 2012 Successful Intersections at Sorpresa Gold Project
- 8. ASX June 13th 2012 High Grade Gold Intersection Sorpresa Project Fifield NSW
- 9. ASX May 28th 2012 <u>Sorpresa Gold Project has Increased Potential at Depth</u>

A video link is provided to a 3D model of the IP Anomaly at Sorpresa (click here).

- 10. ASX April 30th 2012 Quarterly Exploration Activities March 2012
- 11. ASX January 31st 2012 (Quarterly Exploration Activities December 2011)
- 12. A video link is provided <u>January 2012 Sorpresa Gold Project Trench 31 Area Review Video</u>
- 13. ASX 28th November 2011 AGM Exploration Presentation Including Key Summary Assay results of Sorpresa
- 14. Rimfire Website Summary Brief history of Sorpresa Mineralisation discovery and style (to September 2011)
- 15. ASX Assays Confirm Significant Gold and Silver at Sorpresa Project 6th July 2011

Metal Prices

As at 14th December 2012, the approx. trading prices (<u>Kitco.com</u>) for metals in New York based on opening Ask in USD were as follows:

Gold	\$1,697/oz
Platinum	\$1,1625/oz
Silver	\$32/oz

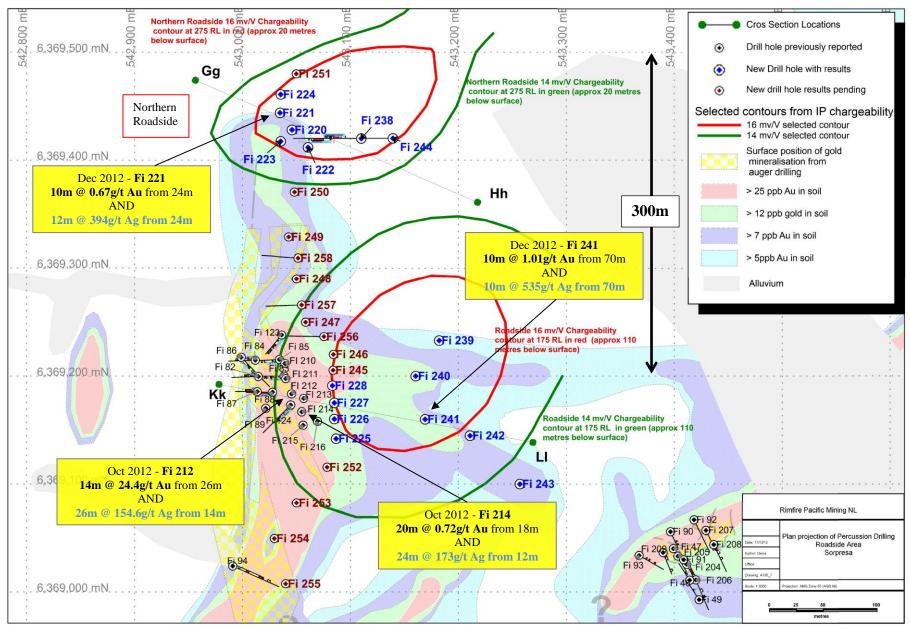
JOHN KAMINSKY Executive Chairman

The information in the report to which this statement is attached that relates to Exploration Results is compiled by Mr Colin Plumridge, who is a Member of The Australian Institute of Mining and Metallurgy, with over 40 years experience in the mineral exploration and mining industry. Mr Plumridge is employed by Plumridge & Associates Pty. Ltd. and is a consulting geologist to the Company. He has sufficient experience, which is relevant to the style of mineralisation and type of deposit under consideration and to the activity, which is being undertaken to qualify as Competent Persons as defined in the 2004 edition of the "Australian Code for Reporting of Mineral Resources and Ore reserves". Mr Plumridge consents to the inclusion in the report of the matters based on his information in the form and context in which it appears.

APPENDIX 1

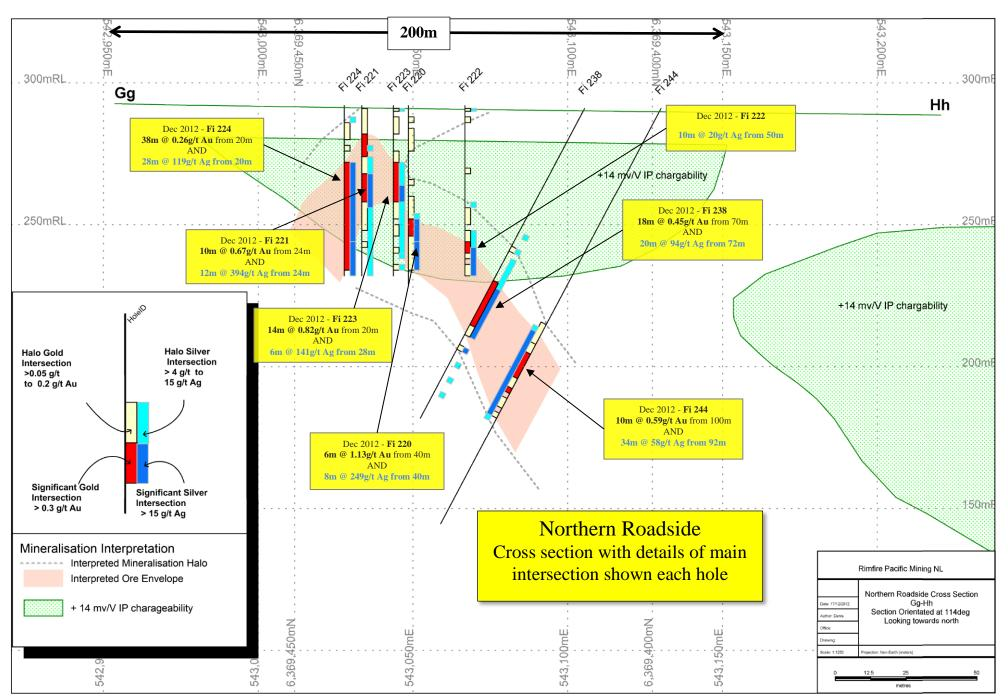
Plan View Drilling Collar Hole Locations at "Roadside Area" Sorpresa Project Area with Previous Percussion Drilling Shown

(On a backdrop of Gold in Bedrock Auger Zones and Soil Geochemistry previously established)

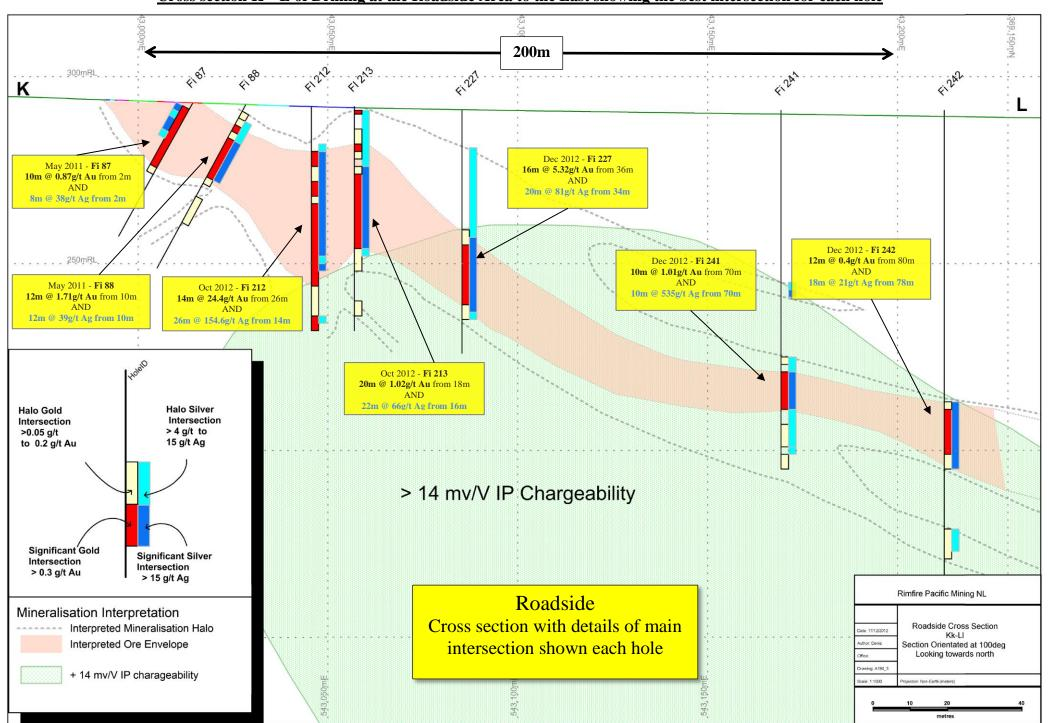


Appendix 1A

Cross section Gg – Hh of Drilling at the Northern Roadside Area showing the best intersection on each hole



Appendix 1B
Cross section K – L of Drilling at the Roadside Area to the East showing the best intersection for each hole



APPENDIX 2

Percussion OHH Drilling - Collar Location and Detailed Au and Ag Assays in g/t, since last report date 5th November 2012

Hole ID	Easting (AGD66)	Northing (AGD66)	RL (AHD) (approx)	Dip	Grid Azimuth (°)	Depth	Drilling Type	Metres Assayed	Area Name	Gold Section Result	Gold Section Depth From	and silver	Silver Section Result	Silver Section Depth From
(units)	(m)	(m)	(m)	(°)	(°)	(m)					(m)			(m)
Fi 217	542438.4	6368179.2	291	-60	305	103	RC	40	Tr-31 SW	8m @ 2.11g/t Au	46			
									incl.	2m @ 6.7 g/t Au	52	with	2m @ 26 g/t Ag	52
									and	2m @ 0.16 g/t Au	54			
									and	10m @ 1.68g/t Au	58	incl.	4m @ 19 g/t Ag	60
									incl.	4m @ 3.2 g/t Au	58			
Fi 218	542450.8	6368170.4	291	-60	305	91	RC	22	Tr-31 SW	6m @ 1.54g/t Au	60	with	2m @ 24 g/t Ag	62
									incl.	2m @ 3.9 g/t Au	60			
									and	2m @ 0.12 g/t Au	70			
									and	2m @ 0.11 g/t Au	76			
Fi 219	542463.9	6368161	291	-60	305	89	RC	32	Tr-31 SW	4m @ 0.59g/t Au	68	with	2m @ 21 g/t Ag	70
									and	2m @ 0.4g/t Au	76			
Fi 220	543045.9	6369428	292	-90	0	63	OHH	57	Northern Roadside	2m @ 0.19 g/t Au	10			
									and	2m @ 0.15 g/t Au	14			
									and	2m @ 0.11 g/t Au	32			
									and	6m @ 1.13g/t Au	40	with	8m @ 249 g/t Ag	40
									and	2m @ 0.16 g/t Au	46	incl.	2m @ 223 g/t Ag	
									and	2m @ 0.1 g/t Au	50	incl.	2m @ 450 g/t Ag	
									and	4m @ 0.15 g/t Au	54	incl.	2m @ 264 g/t Ag	
												and	10m @ 16 g/t Ag	48
Fi 221	543034.8	6369443.7	292	-90	0	60	OHH	59	Northern Roadside	6m @ 0.16g/t Au	2			
									and	8m @ 0.34g/t Au	10			
									and	2m @ 0.19 g/t Au	22			
									and	10m @ 0.67g/t Au	24	with	12m @ 394g/t Ag	
												incl.	2m @ 300 g/t Ag	
												incl.	2m @ 400 g/t Ag	
												incl.	2m @ 932 g/t Ag	
												incl.	2m @ 580 g/t Ag	
									and	2m @ 0.23 g/t Au	42	and	24m @ 7 g/t Ag	36
														1

Note: (1) Where Metres are not yet assayed for Fi 217 to Fi 244 these will be eventually assayed as 4m composites but are not considered particularly prospective for Au or Ag

<u>Legend</u>: **NS** = No section in Hole; **Pending** = Assays not yet finalised; **Tr - 31** = Trench 31 wider area; **NA** = No Assays performed <u>Method</u>: Samples were individually split on 1m intervals, then composited on 2m intervals (unless otherwise stated). Subsampled (2kgs) then despatched to ALS laboratories. Au Fire assay Method AA26 was performed on 50g subsamples. For Silver, methods ME-ICP61 (<100g/t Ag) and Ag-OG46 (>100g/t Ag), Aqua regia Digest were used.

Percussion OHH Drilling - Collar Location and Detailed Au and Ag Assays in g/t, since last report date 5th November 2012

Hole ID	Easting (AGD66)	Northing (AGD66)	RL (AHD) (approx)	Dip	Grid Azimuth (°)	Depth	Drilling Type	Metres Assayed	Area Name	Gold Section Result	Gold Section Depth From	and silver	<u>Silver</u> Section Result	Silver Section Depth From
(units)	(m)	(m)	(m)	(°)	(°)	(m)					(m)			(m)
Fi 222	543060.6	6369411.8	292	-90	0	60	ОНН	59	Northern Roadside	2m @ 0.12 g/t Au	38			
									and	2m @ 0.15 g/t Au	46	and	6m @ 8 g/t Ag	44
									and	4m @ 0.42g/t Au	48			
									and	2m @ 0.13 g/t Au	52	and	10m @ 20 g/t Ag	50
									and	2m @ 0.13 g/t Au	56			
Fi 223	543035.5	6369417.3	292	-90	0	60	ОНН	59	Northern Roadside	2m @ 0.14 g/t Au	8			
									and	4m @ 0.15 g/t Au	16	and	8m @ 6 g/t Ag	20
									and	14m @ 0.82g/t Au	20	and	6m @ 141 g/t Ag	28
									and	2m @ 0.17 g/t Au	38	incl.	2m @ 273 g/t Ag	32
									and	2m @ 0.11 g/t Au	44	and	18m @ 13 g/t Ag	34
									and	2m @ 0.13 g/t Au	50			
Fi 224	543035.5	6369460.7	292	-90	0	60	OHH	59	Northern Roadside	38m @ 0.26g/t Au	20	with	28m @ 119 g/t Ag	20
												incl.	2m @ 189 g/t Ag	22
												incl.	4m @ 301 g/t Ag	28
												incl.	4m @ 174 g/t Ag	40
												and	12m @ 17 g/t Ag	48
Fi 225	543086.6	6369142.1	292	-90	0	60	OHH	52	Roadside East	6m @ 3.85g/t Au	46	and	4m @ 16 g/t Ag	28
									incl.	2m @ 9.8g/t Au	48	and	12m @ 13g/t Ag	40
									and	4m @ 0.22 g/t Au	52			
Fi 226	543085	6369160.2	292	-90	0	60	ОНН	58	Roadside East	2m @ 0.1g/t Au	30	and	14m @ 7 g/t Ag	12
									and	2m @ 0.11g/t Au	36	and	16m @ 19 g/t Ag	38
									and	2m @ 2.45g/t Au	42			
									and	2m @ 0.19 g/t Au	46			
									and	6m @ 0.9g/t Au	48			
Fi 227	543085	6369175	292	-90	0	65	ОНН	52	Roadside East	4m @ 0.17 g/t Au	32	and	24m @ 6 g/t Ag	10
									and	16m @ 5.32g/t Au	36	and	20m @ 81 g/t Ag	34
									incl.	2m @ 38.2g/t Au	40	incl.	2m @ 413 g/t Ag	40
	·		<u> </u>					_	and	4m @ 0.2 g/t Au	52	, <u>-</u>	-	
Fi 228	543083.2	6369191.1	292	-90	0	63	OHH	62	Roadside East	10m @ 1.01g/t Au	32	and	28m @ 7 g/t Ag	4
									and	2m @ 0.17 g/t Au	48	and	12m @ 112 g/t Ag	32
									and	8m @ 0.84g/t Au	50	incl.	6m @ 189 g/t Ag	36
												and	12m @ 16 g/t Ag	44
												and	4m @ 412 g/t Ag	56
												incl.	2m @ 751 g/t Ag	56
										·		and	2m @ 13 g/t Ag	60
												-		
Fi 229	to be drilled													
Fi 230	to be drilled													

Percussion OHH Drilling - Collar Location and Detailed Au and Ag Assays in g/t, since last report date 5th November 2012

Hole ID	Easting (AGD66)	Northing (AGD66)	RL (AHD) (approx)	Dip	Grid Azimuth (°)	Depth	Drilling Type	Metres Assayed	Area Name	Gold Section Result	Gold Section Depth From	and silver	Silver Section Result	Silver Section Depth From
(units)	(m)	(m)	(m)	(°)	(°)	(m)					(m)			(m)
Fi 231	542457.5	6368185.2	292	-60	305	91	RC	54	Tr-31 SW	2m @ 0.1g/t Au	48			
									and	2m @ 5.24g/t Au	50	with	2m @ 19 g/t Ag	50
									and	2m @ 0.17g/t Au	64			
Fi 232	542470.3	6368176.7	292	-60	305	91	RC	54	Tr-31 SW	2m @ 0.11g/t Au	34			
									and	4m @ 0.32 g/t Au	64			
									and	2m @ 0.15g/t Au	70			
									and	2m @ 1.97g/t Au	72	with	2m @ 18 g/t Ag	72
									and	2m @ 0.12g/t Au	74			
Fi 233	542482.5	6368167.7	292	-60	305	109	RC	60	Tr-31 SW	4m @ 0.23g/t Au	42		No Intersection	
									and	2m @ 0.1g/t Au	82			
Fi 234	542418	6368172	292	-60	305	91	RC	18	Tr-31 SW	2m @ 0.15g/t Au	46			
									and	4m @ 0.77g/t Au	48			
									and	2m @ 1.27g/t Au	56	with	8m @ 8.9g/t Ag	56
									and	4m @ 0.16g/t Au	58			
Fi 235	542430.5	6368163.7	292	-60	305	91	RC	20	Tr-31 SW	2m @ 0.20g/t Au	58			
									and	2m @ 0.19g/t Au	62			
									and	6m @ 0.89g/t Au	64	and	2m @ 64 g/t Ag	68
									and	2m @ 0.27g/t Au	74			
Fi 236	542442.7	6368155	292	-60	305	91	RC	36	Tr-31 SW	2m @ 0.38g/t Au	54			
									and	2m @ 0.14g/t Au	64			
									and	2m @ 10.8g/t Au	66	with	2m @ 27 g/t Ag	66
									and	2m @ 0.16g/t Au	68			
									and	2m @ 0.12g/t Au	84			1
=:		505040= -							- 0.1 SW	2 22 5 5			6 0 T 0 t :	1
Fi 237	542470.4	6368195.9	291	-60	305	91	RC	26	Tr-31 SW	8m @ 0.7g/t Au	44	with	6m @ 7.2 g/t Ag	1
									and	2m @ 2.07g/t Au	56			1
									and	2m @ 0.13g/t Au	58			

Percussion OHH Drilling - Collar Location and Detailed Au and Ag Assays in g/t, since last report date 5th November 2012

Hole ID	Easting (AGD66)	Northing (AGD66)	RL (AHD) (approx)	Dip	Grid Azimuth (°)	Depth	Drilling Type	Metres Assayed	Area Name	Gold Section Result	Gold Section Depth From	and silver	<u>Silver</u> Section Result	Silver Section Depth From
(units)	(m)	(m)	(m)	(°)	(°)	(m)					(m)			(m)
Fi 238	543110	6369420	291	-60	270	126	RC	66	Northern Roadside	18m @ 0.45g/t Au	70	and	12m @ 12 g/t Ag	60
									and	2m @ 0.16g/t Au	88	and	20m @ 94 g/t Ag	72
									and	2m @ 0.23g/t Au	96	incl.	2m @ 207 g/t Ag	74
												incl.	4m @ 192 g/t Ag	84
												and	2m @ 169 g/t Ag	96
Fi 239	543182.2	6369232.9	291	-90	-	163	RC	58	Roadside East extensions	6m @ 0.19g/t Au	90	with	6m @ 34 g/t Ag	90
									and	2m @ 0.25g/t Au	110	and	10m @ 8 g/t Ag	102
									and	2m @ 0.1g/t Au	114	and	6m @ 22 g/t Ag	112
Fi 240	543160.4	6369200	291	-90	-	145	RC	80	Roadside East extensions	2m @ 0.18g/t Au	16	and	4m @ 10 g/t Ag	62
									and	4m @ 0.25g/t Au	66	and	8m @ 25 g/t Ag	66
Fi 241	543169.1	6369160	291	-90	-	96	RC	68	Roadside East extensions				2m @ 30 g/t Ag	48
										10m @ 1.01g/t Au	70	with	10m @ 535 g/t Ag	70
									and	2m @ 0.12g/t Au	88	incl.	2m @ 118 g/t Ag	70
									and	2m @ 0.10g/t Au	92	incl.	2m @ 141 g/t Ag	74
												incl.	2m @ 2020 g/t Ag	76
												incl.	2m @ 351 g/t Ag	78
Fi 242	543210.75	6369144.9	291	-90	-	139	RC	42	Roadside East extensions	12m @ 0.4g/t Au	80	with	18m @ 21 g/t Ag	78
Fi 243	543256.95	6369100	291	-90	0	163	RC	46	Roadside East extensions	4m @ 0.14g/t Au	90	and	2m @ 7 g/t Ag	104
									and	2m @ 0.42g/t Au	120			
									and	2m @ 0.14g/t Au	122			
Fi 244	543139.35	6369420.15	291	-60	270	169	RC	46	Northern Roadside	8m @ 0.19g/t Au	88		34m @ 58 g/t Ag	92
									and	10m @ 0.59g/t Au	100	incl.	4m @ 219 g/t Ag	100
									and	2m @ 0.33g/t Au	114	incl.	2m @ 135 g/t Ag	108
						Drilled (m)		Assayed (m)						
					Totals	2387		1245						

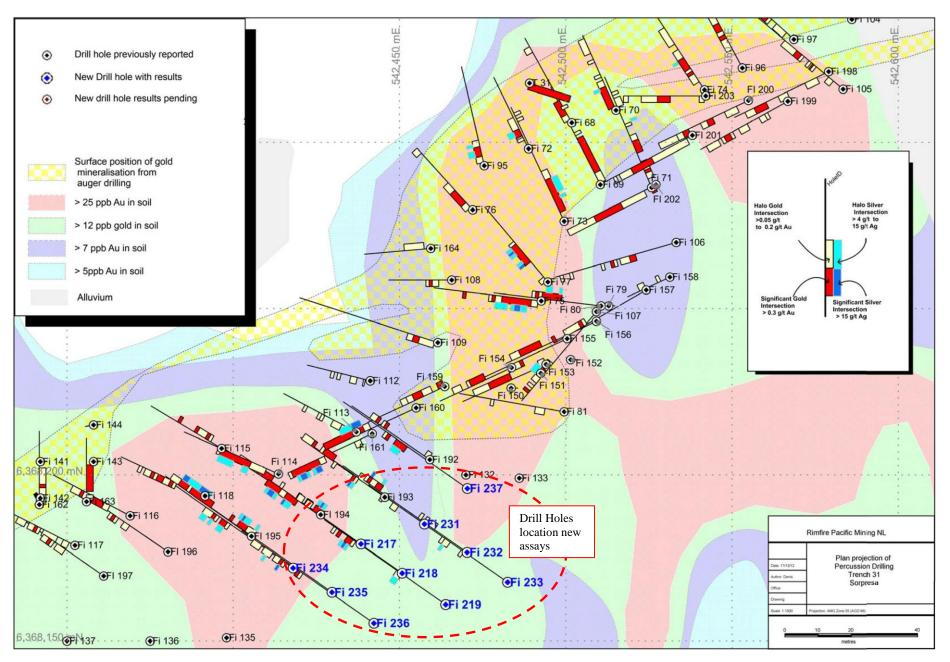
Percussion Drilling Completed - Collar Location Assays Pending

Hole ID	Easting (AGD66)	Northing (AGD66)	RL (AHD) (approx)	Dip	Grid Azimuth (°)	Depth	Drilling Type	Metres Assayed	Area Name	Gold Section Result	Gold Section Depth From	and silver	Silver Section Result	Silver Section Depth From
(units)	(m)	(m)	(m)	(°)	(°)	(m)					(m)			(m)
Fi 245	543084	6369206	291	-90	0	60	OHH		Roadside	Pending				
Fi 246	543084	6369220	291	-89	80	63	OHH		Roadside	Pending				
Fi 247	543058	6369250	291	-90	0	60	ОНН		Roadside	Pending				
Fi 248	543050	6369290	291	-90	0	60	OHH		Roadside	Pending				
Fi 249	543043	6369329	291	-90	0	60	OHH		Northern Roadside	Pending				
Fi 250	543048	6369371	291	-90	0	60	ОНН		Northern Roadside	Pending				
Fi 251	543050	6369480	291	-88	204	57	ОНН		Northern Roadside	Pending				
Fi 252	543078	6369116	292	-89	195	73	ОНН		Roadside	Pending				
Fi 253	543050	6369082	292	-89	212	60	ОНН		Roadside	Pending				
Fi 254	543030	6369050	291	-88	163	66	ОНН		Roadside	Pending				
Fi 255	543040	6369008	291	-89	230	63	ОНН		Roadside	Pending				
Fi 256	543075	6369237	291	-60	271	78	ОНН		Roadside	Pending				
Fi 257	543055	6369266	291	-62	268	66	ОНН		Roadside	Pending				
Fi 258	543051	6309309	291	-61	274	69	ОНН		Roadside	Pending				
Fi 1001	543775	6369780	291	-61	227	75	ОНН		North of Sorpresa Exploration	Pending				
Fi 1002	543730	6369894	290	-88	140	60	ОНН		North of Sorpresa Exploration	Pending				
Fi 1003	543747	6369901	290	-88.5	35	69	ОНН		North of Sorpresa Exploration	Pending				
Fi 1004	543767	6369906	290	-90	0	66	ОНН		North of Sorpresa Exploration	Pending				
Fi 1005	544121	6369704	290	-90	0	45	ОНН		North of Sorpresa Exploration	Pending				
Fi 1006	544111	6369695	290	-90	0	48	ОНН		North of Sorpresa Exploration	Pending				
Fi 1007	543795	6369585	292	-89	170	81	ОНН		North of Sorpresa Exploration	Pending				
Fi 1008	543748	6369630	291	-88.5	230	57	ОНН		North of Sorpresa Exploration	Pending				
Fi 1009	543188	6365702	275	-90	0	38	ОНН		Platina South Exploration	Pending				
Fi 1010	543264	6365610	274	-90	0	45	ОНН		Platina South Exploration	Pending				
Fi 1011	543613	6365725	273	-90	0	45	ОНН		Platina South Exploration	Pending				
Fi 1012	543012	6365502	275	-90	0	42	ОНН		Platina South Exploration	Pending				
						Drilled (m)		Assayed (m)						
						1566		0	Metres Drilled since last ASX Release					

APPENDIX 3

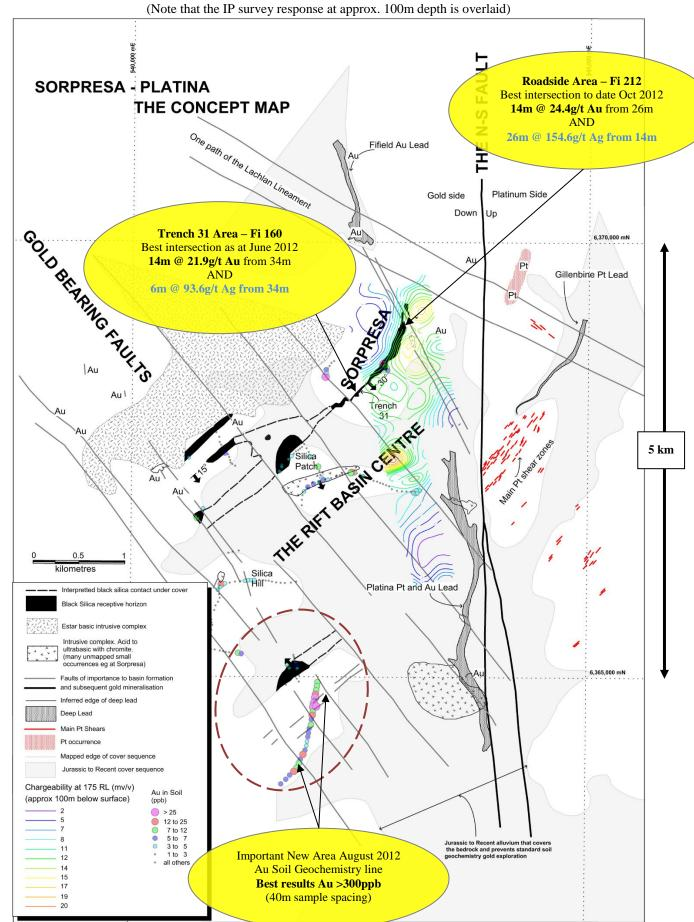
Plan View Drilling Collar Hole Locations at "Trench 31 Area" Sorpresa Project Area with Previous Percussion Drilling Shown

(On a backdrop of Gold in Bedrock Auger Zones and Soil Geochemistry previously established)

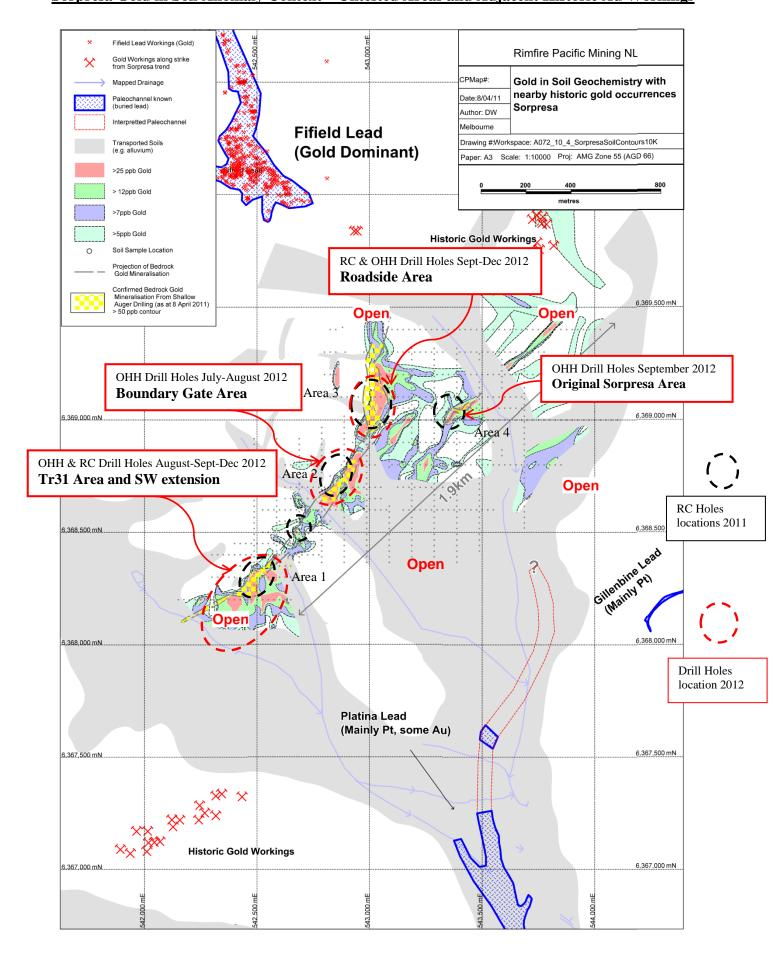


Appendix 4

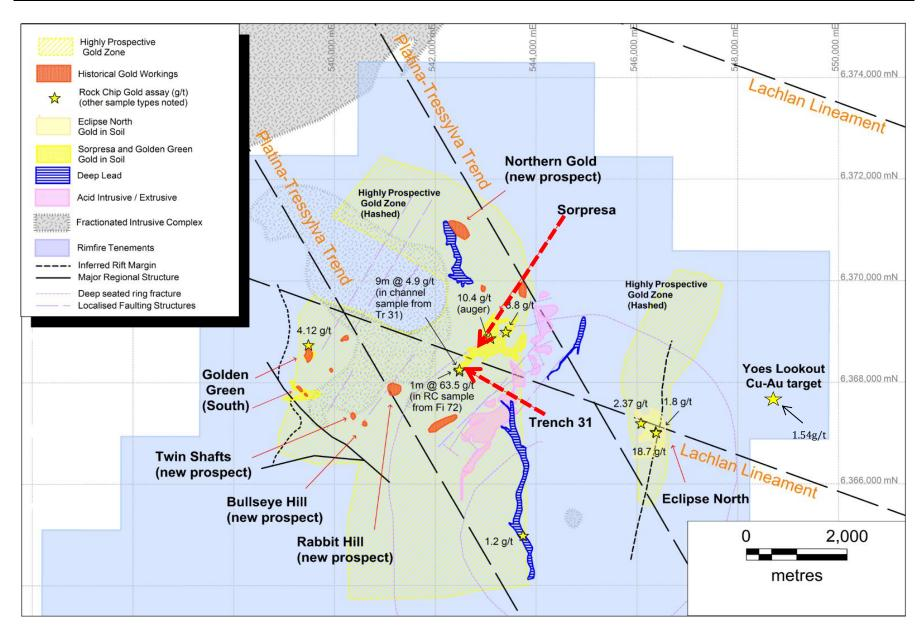
The Geological Concept Model – Syncline Rift Basin in Plan View



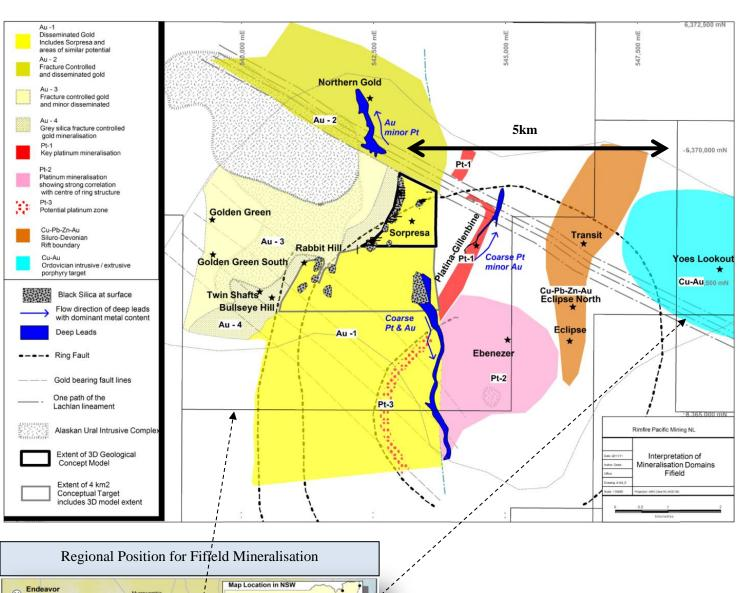
Appendix 5
Percussion Drill Locations Sorpresa 2011 and 2012
Sorpresa Gold in Soil Anomaly Context – Untested Areas and Adjacent Historic Au Workings

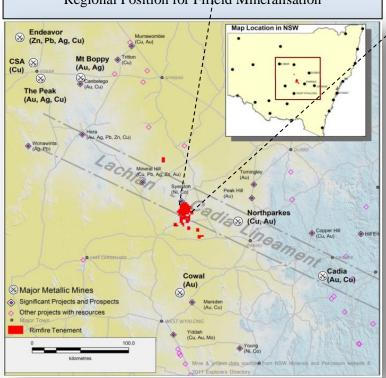


<u>APPENDIX 6</u>
EL5534 The Sorpresa Area Anomalous Gold Zone – within the wider Fifield Gold Observations "Some" New Prospects Highlighted



Appendix 7
Project Locations at Fifield NSW within Lachlan-Cadia Lineament and Metal Zoning Interpretations at Rimfire Fifield Project Areas





Rimfire tenements shown in red (at left) within the Lachlan-Cadia Lineament.

Metal zoning interpreted (above) within key Rimfire Tenements at Fifield, making this an exciting location for discoveries.

Note the Black Silica areas (above) mapped as part of the Au receptive horizon inferred